# PART 3 Standards and practices for LAP

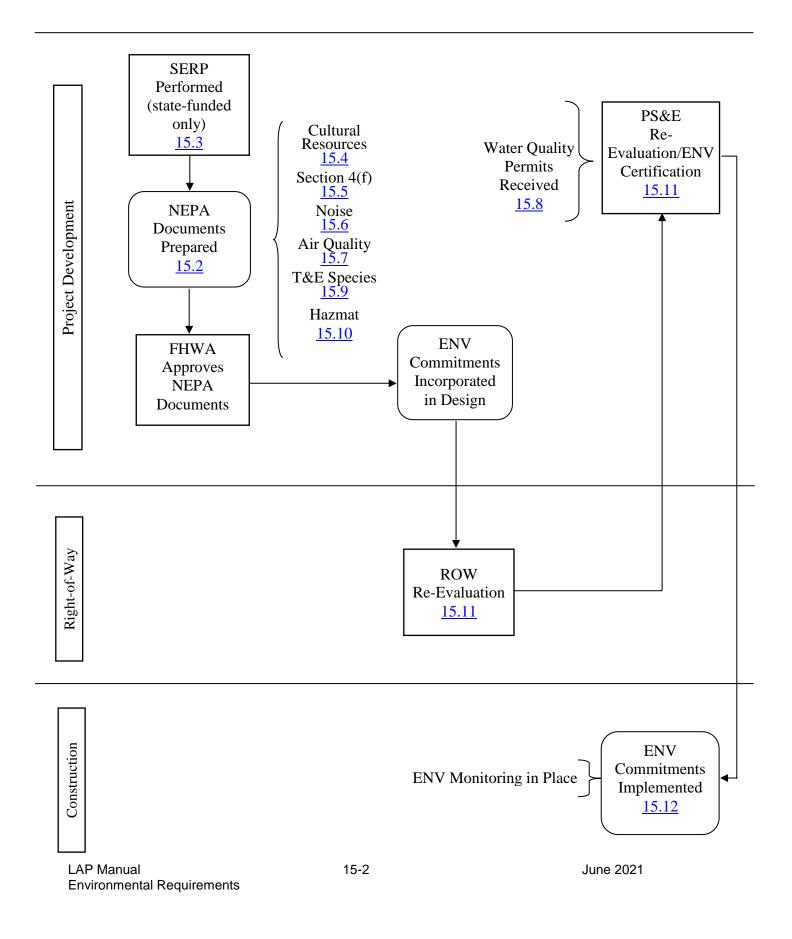
Chapter 15

**Environmental** 

Requirements

Locally Administered Projects (LAP) Manual

# CHAPTER 15 ENVIRONMENTAL FLOW CHART



# CHAPTER 15 ENVIRONMENTAL REQUIREMENTS

15.1 **GENERAL ENVIRONMENTAL PROCEDURES** 15.2 NATIONAL ENVIRONMENTAL POLICY ACT (NEPA) COMPLIANCE 15.3 STATE ENVIRONMENTAL REVIEW PROCESS (SERP) 15.4 <u>CULTURAL RESOURCES</u> 15.5 SECTION 4(F) EVALUATIONS 15.6 NOISE STUDIES AND ABATEMENT 15.7 AIR QUALITY 15.8 WATER QUALITY PERMITS 15.9 THREATENED AND ENDANGERED SPECIES 15.10 HAZARDOUS MATERIALS 15.11 ENVIRONMENTAL RE-EVALUATIONS & CERTIFICATION 15.12 ENVIRONMENTAL COMPLIANCE DURING CONSTRUCTION Chapter 15 - Environmental Checklist Preliminary Environmental Inventory (Example)

# 15.1 - GENERAL ENVIRONMENTAL PROCEDURES

- 15.1.1 Introduction
- 15.1.2 Summary of Requirements/Submittals Table

#### **APPENDICES**

- A <u>Tasks/Submittals/Responsibilities Table</u>
- B Environmental Legislative, Regulatory, and Executive Orders References

#### 15.1 GENERAL ENVIRONMENTAL PROCEDURES

#### 15.1.1 Introduction

Compliance with state and federal environmental laws, regulations, and executive orders is essential for the successful development and delivery of any transportation project. The project scope, funding, and potential environmental impacts will determine the specific laws, regulations, and executive orders that must be addressed during design and construction. In the sections that follow, some of the most common environmental requirements are discussed in detail; however, the LPA must be advised that this chapter is by no means comprehensive.

Examples of other Environmental areas/issues applicable to Federal-aid projects not covered in this chapter which the LPA needs to be aware of include, but are not limited to:

- Environmental Justice (Chapter 17.2.3)
- Section 6(f) Land and Water Conservation Act
- Agricultural/Forrestal Districts
- Open Space Easements
- Prime Farmland
- Invasive Species
- Residential and Commercial Relocations (Chapter 16.6.3)
- Cumulative and Indirect Impacts

Moreover, while most of the environmental requirements discussed in this chapter are for federal-aid projects, there are environmental requirements for state-funded projects as well, very few of which are touched on here. For these reasons, it is extremely important the LPA contact <a href="VDOT District Environmental Managers">VDOT District Environmental Managers</a> and their technical staff for guidance very early in the project development process.

In order to initiate a project review, the LPA must submit information about their project and its location, on the <u>VDOT's Project Early Notification Form (EQ-429</u>), including a project location on a topographic map, to the VDOT Project Coordinator for

conveyance to the District Environmental Manager (or designee). Project information should include all possible project features, such as sidewalks/shared use paths, culverts/bridge structures, storm water management basins, and potential noise barrier walls, even if the decision has not yet been made to include them in the project. The more detailed and comprehensive information the LPA provides, the better the environmental resource information, feedback, and guidance they will receive from the District Environmental Manager (or designee).

In order to ensure that VDOT and the LPA are clear regarding environmental expectations, VDOT strongly recommends that an environmental kick-off meeting be held. This may be as simple as a telephone conversation with the VDOT Project Coordinator and Environmental Staff or it may occur within a formal scoping meeting.

At the kick-off meeting, the VDOT District Environmental Manager (or designee) will provide the LPA with a completed copy of the <a href="Environmental Scoping">Environmental Scoping</a>
<a href="Recommendations">Recommendations</a> document, as well as other documentation relevant to the project. The LPA should use the information on this form to determine the environmental requirements for their project and whether or not assistance from a consultant is needed.

In accordance with <u>Chapter 11</u>, Consultant Services, of this manual, VDOT can assist the LPA by reviewing the scopes of consultant services or determining the appropriateness of their proposals for environmental work.

Finally, LPAs are advised that locally administered projects—like VDOT-administered projects—are tracked on VDOT's external dashboard so that the public can see how the projects are performing in accordance with schedule and budget. It is important that the LPA's project schedule and budget are both comprehensive and reasonable, accounting for all required environmental activities, the time needed to complete the activities, and budget to support the completion of the activities. It is essential that LPA's provide VDOT with supporting documentation demonstrating completion of the environmental work and the fulfillment of environmental commitments, especially that relate to NEPA and water quality permits.

# 15.1.2 Summary of Requirements/Submittals Table

Appendix 15.1-A provides a summary of the necessary environmental tasks, submittals, and file documentation that must be completed for a typical federal-aid project. The summary also includes references to submittal timing, recordkeeping requirements, and review times, as well as LPA and VDOT responsibilities associated with each item. While Appendix A 15.1-A provides a summary list of mandatory tasks, submittals, and file documentation, it does **not** provide details of all of the activities that must take place prior to- or after each identified submittal or task. The LPA is encouraged to contact the District Environmental Manager (or designee) for more information on these activities.

# APPENDIX 15.1 – A Summary Table of Primary Tasks/Responsibilities

| Task/Submittal/ File<br>Documentation   | LPA Responsibility                                       | VDOT Responsibility  | Submittal<br>Timing/Recordkeeping<br>Requirement/Review<br>Timeframe  |
|---|--|--|---|
| EQ-429 – Project Early<br>Notification form   | Submit a completed EQ-429 with project location map      | Enter into CEDAR   | EQ-429 submitted by LPA to<br>VDOT prior to project Kick-off or<br>at Scoping Meeting   |
| Environmental Scoping Form  | N/A  | Complete and provide to the LPA at Kick-<br>off or Scoping Meeting                           | VDOT provide to LAP at Kick-off or Scoping Meeting  |
| State Environmental Review Process/PEI Exemption / / Preliminary Environmental Inventory (PEI) project value >\$500,000 (only applicable on state- funded projects) | N/A  | PEI exemption notification to LPA; or complete State Agency Coordination; provide PEI to LPA | VDOT PEI to LPA within– 60 calendar days  |
| NEPA Concurrence Form   | Submit completed form to VDOT (not required for PCE)     | Coordinate with FHWA; convey level of NEPA document to LPA; enter into CEDAR                 | LPA submits to VDOT prior to<br>beginning NEPA document;<br>VDOT submits form to FHWA for<br>review/concurrence within 5 days<br>of receipt |
| NEPA – PCE/CE   | Make publicly available prior to R/W acquisition for CEs | Review/coordinate with FHWA; provide approved document back to LPA; enter into CEDAR.        | LPA will submit draft PCE/CE 60 days prior to Public Hearing; VDOT will review and notify the LPA within: PCE - 5 days CE - 10 days         |

| Task/Submittal/ File<br>Documentation   | LPA Responsibility   | VDOT Responsibility  | Submittal<br>Timing/Recordkeeping<br>Requirement/Review<br>Timeframe   |
|---|--|--|--|
| NEPA – Build/No-Build<br>EA. Purpose and Need<br>Chapter; Alternatives<br>Chapter; Revised EA | Complete build/no-build EA prior to Public Hearing. Complete Revised EA and receive FONSI prior to any R/W acquisition.  | Review/coordinate build/no-build EA with FHWA to determine if the EA needs to be at the Public Hearing or will require a notice of availability; Review/coordinate Revised EA and FONSI request with FHWA for FONSI decision; enter into CEDAR; coordinate with FHWA for federal permitting dashboard. | LPA must submit build/no-build EA to VDOT 60 days prior to anticipated public release and should be available 30 days prior to Public Hearing.  VDOT review - 15 days for each individual section (this does not include FHWA review time)  The FONSI must be issued within 1 year from signature on the NEPA Concurrence Form, and the EA cannot exceed 75 pages. |
| NEPA – EIS or Multi-<br>Alternative EA  | Detail all VDOT and Locality<br>NEPA Document<br>responsibilities within the<br>Project Administration<br>Agreement's (PAA) Appendix-A.  | Manage and complete EIS or multi-<br>alternative EA; collaborate with LPA and<br>coordinate with FHWA for public<br>availability; coordinate FONSI/ROD<br>decision with FHWA; enter into CEDAR;<br>coordinate with FHWA for federal<br>permitting dashboard.   | PAA required, detailing VDOT management of the NEPA document and the support to be provided by the LPA.  The FONSI for a multi-alternative EA must be issued within 1 year from signature on the NEPA Concurrence Form. The ROD for an EIS must be issued within 2 years of the Notice of Intent.  |
| Section 106 Process<br>(Cultural Resources)   | Identify historic properties within Area of Potential Effects. Assess effects Coordinate both eligibility and effect with VDHR. Submit documentation to VDOT. Coordinate with FHWA, VDHR, and VDOT on MOA. | Enter into CEDAR   | VDHR effect determination concurrence (or MOA) and supporting documentation submitted by LPA to VDOT prior to/or concurrent with submittal of NEPA documentation.  |

| Task/Submittal/ File<br>Documentation                 | LPA Responsibility   | VDOT Responsibility   | Submittal Timing/Recordkeeping Requirement/Review Timeframe   |
|---|--|---|---|
|   |  |   | A no adverse effect determination can take up to 3 months to coordinate and an adverse effect can take up to a year to coordinate.  |
| Noise Studies and<br>Abatement                        | Submit draft and final Preliminary and/or Final Noise Design reports to VDOT. Update draft to address the comments provided by VDOT. | Determine if Type I; review/comment on draft Report; enter into CEDAR when final. | LPA completes Preliminary Noise Analysis and submits to VDOT prior to completing NEPA documentation. LPA completes a Final Design Noise Analysis after design approval and prior to R/W authorization.  The development of a preliminary noise analysis usually takes 2-3 |
|   |  |   | months after receipt of traffic. This includes time needed for review and comment.  |
| Air Quality Studies                                   | Submit draft and final reports to VDOT   | Review /comment on Report; enter into CEDAR                                       | LPA submits to VDOT prior to completing NEPA documentation.  The completion of any air study usually takes 2-3 months from the receipt of traffic. This includes time needed to review the initial draft and finalize.  |
| EQ-121 (Hazardous<br>Materials Due Diligence<br>form) | Complete necessary studies and submit copies, and completed/signed form to VDOT.   | Upload signed EQ-121 into CEDAR   | LPA submits to VDOT for Right-<br>of-Way Certification prior to Right-<br>of-Way Acquisition.   |

| Task/Submittal/ File<br>Documentation  | LPA Responsibility   | VDOT Responsibility  | Submittal<br>Timing/Recordkeeping<br>Requirement/Review<br>Timeframe   |
|--|--|--|--|
| Natural Resources (EQ-<br>555 Water Quality<br>Permits and Natural<br>Resource Due Diligence<br>Certification/Checklist for<br>locally administered<br>projects) | Coordinate with VDOT and regulatory agencies to determine if permits /T&E clearances are necessary                                       | Upload signed EQ-555 into CEDAR  | Locality submits to VDOT EQ-555 with regulatory agency correspondence and copies of any permits/T&E clearances prior to VDOT's completion of Environmental Certification/PS&E Re-evaluations. T&E clearance must be current at time of certification. Refer to Section 15.9.3 for additional T&E Guidance. |
| Environmental Certification and Re- evaluation at R/W Authorization and Construction Advertisement   | Notify VDOT PC ready for authorization at R/W and/or construction advertisement. Submits final R/W and/or final design plans to VDOT PC. | R/W Re-evaluation form (EQ-201);<br>PS&E Re-evaluation form (EQ-200);and<br>Environmental Certification form (EQ-<br>103) completed by VDOT; provide to<br>LPA; enter into CEDAR | VDOT completes Re-evaluations and Certification within 15 business days of the receipt of the PM-130 form and necessary environmental documentation.   |

#### **APPENDIX 15.1 - B**

# **Environmental Legislative, Regulatory, and Executive Orders References**

#### National Environmental Policy Act (NEPA)

- National Environmental Policy Act, 42 U.S.C. 4332(2)(C) PL 91-910
- Safe, Accountable, Flexible, Efficient Transportation Equity Act: A legacy for Users (SAFETEA-LU) PL 109-59
- Moving Ahead for Progress in the 21st Century (MAP-21) Transforming the Way We Build, Maintain, and Manage Our Nation's Highways P.L. 112-141
- Fixing America's Surface Transportation (FAST) Act PL 114-94
- Clean Air Act, as amended, 42 U.S.C. 1857 PL 95-95
- Federal Aid Highway Act of 1970 23 U.S.C. 109 (h)(i)(j)
- Federal Highway Administration's Noise Regulations, 23 CFR Part 772
- Transportation Conformity Regulations, 40 CFR Parts 51 and 93
- National Historic Preservation Act 54 U.S.C. 300101 et seq.
- Section 4(f) 23 CFR 774
- Endangered Species Act, 1973, as amended, 16 U.S.C. 1531-15443
- Farmland Protection Policy Act, 1981, 7 C.F.R. 658
- Section 6(f) of the Land and Water Conservation Fund Act (Section 6(f)) 16
   U.S.C. 4601-8(f)
- Transportation Alternatives Activities, 23 U.S.C. 101(a)(35); 23 U.S.C. 133(b)
- Federal Highway Administration Regulations Governing the Preparation of Environmental Documents, 23 C.F.R. 771
- Regulations for Implementing the Procedural Provision of the National Environmental Policy Act, 1978, 40 C.F.R. 1500-1508
- National Recreational Trails Program, 23 U.S.C. 206
- National Scenic Byways Program, 23 U.S.C. 162
- Procedures for Abatement of Highway Traffic Noise, Federal Aid Program Guide, 23 C.F.R. 772
- Section 106 of the National Historic Preservation Act, 54 U.S.C. 306108; 36 C.F.R. Part 800; 36 C.F.R. Part 60; 36 C.F.R. Part 63

- Archaeological Resources Protection Act, 16 U.S.C. 470 aa-mm; 32 C.F.R. 229; 36 C.F.R. 79; 36 C.F.R. 296; 43 C.F.R. 7
- Wilderness Act, 36 C.F.R. 293; 43 C.F.R., 8560; 50 C.F.R. 35
- Wild and Scenic Rivers Act, 36 C.F.R. 297
- Uniform Relocation Assistance and Real Property Acquisition Act of 1970, 49 C.F.R. 24
- Title VI of the Civil Rights Act of 1964, 49 C.F.R. 21; 23 C.F.R. 200
- Resource Conservation and Recovery Act of 1976 (RCRA), 40 CFR §260 et seq.
- Hazardous and Solid Waste Amendments (HSWA) of 1984
- Emergency Planning and Community Right to Know Act (EPCRA) 40 CFR Part 355
- Comprehensive Environmental Response Compensation and Liability Act, 40 CFR §300 et seq. and 29 CFR §1910
- Superfund Amendments and Reauthorization Act (SARA), 40 CFR §300 et seq.
- Hazardous Materials Transportation Act (HMTA), 49 CFR 171-180
- Occupational Safety and Health Act of 1970, 29 U.S.C §651-678
- Federal Water Pollution Control Act, Public Law 101-508 §1388 et. seq.
- Safe Drinking Water Act of 1974, 40 CFR §104 et seq.
- Clean Air Act, 40 CFR §§60 and 763 et seq.
- Toxic Substances Control Act (TSCA) 40 CFR §761
- Federal Insecticide, Fungicide, Rodenticide Act (FIFRA), 86 Sta. §973 et seq.
- Fish and Wildlife Coordination Act ,16 U.S.C 661-666 PL 93-205
- Clean Water Act, 33 U.S.C 1251-1376
- Rivers and Harbors Act of 1899, 33 U.S.C 401 et seq.
- Coastal Zone Management Act (1972), 16 U.S.C
- Tennessee Valley Act of 1933
- Endangered Species Act, 1973, as amended, 16 U.S.C. 1531-15443
- Executive Order 13112: Invasive Species

- Executive Order 11988: Floodplain Management, as amended by Executive Order 12148
- Executive Order 12898: Federal Actions to Address Environmental Justice in Low Income Populations and Minority Populations, as amended by Executive Order 12948
- Executive Order 11990: Protection of Wetlands
- Executive Order 11514: Protection and Transportation Alternatives of Environmental Quality
- Executive Order 12630: Governmental Actions and Interference with Constitutionally Protected Property Rights
- Executive Order 13166: Improving Access to Services for Persons with Limited English Proficiency
- Executive Order 13186: Responsibilities of Federal Agencies to Protect Migratory Birds
- Executive Order 13195: Trails for America in the 21st Century
- Executive Order 13352: Facilitation of Cooperative Conservation
- Executive Order 13392: Improving Agency Disclosure of Information
- Executive Order 13406: Protection the Property Rights of the American People

#### **State Environmental Review Process**

Code of Virginia Section 10.1-1188 (B)

#### **Cultural Resources**

- Section 106 of the National Historic Preservation Act, 54 U.S.C 306108
- Protection of Historic Properties, 36 CFR Part 800
- National Register of Historic Places, 36 C.F.R. Part 60; 36 C.F.R. Part 63
- Section 4(f) of the Department of Transportation Act, 49 U.S.C. 303 and 23 USC 138, 23 CFR 774
- National Environmental Policy Act, 42 U.S.C 4321-4347, Pub. L. 91-190
- Environmental Impact Reports of State Agencies, Code of Virginia 10.1-1188
- Permit required to conduct field investigations; ownership of objects of antiquity; penalty, Code of Virginia 10.1-2302

- Permit required for the archaeological excavation of human remains, Code of Virginia 10.1-2305
- Underwater historic property; penalty, Code of Virginia, 10.1-2214

#### Section 4(f)

- 23 CFR 774
- Title 49 U.S.C. Section 303
- Title 23 U.S.C. Section 138

#### **Noise Studies and Abatement**

- National Environmental Policy Act, 42 U.S.C 4332(2)(C) PL 91-910
- Noise Control Act of 1972, 42 U.S.C Chapter 65 Section 4901 et seq.
- Federal Aid Highway Act of 1970, 23 U.S.C 109(h)(i)(j)
- Safe, Accountable, Flexible, Efficient Transportation Equity Act: A Legacy for Users (SAFETEA-LU)
- Federal Highway Administration's Noise Regulations, 23 CFR 772
- Section 33.1-12 of the Code of Virginia.
- State Noise Abatement Policy

#### **Air Quality**

- National Environmental Policy Act, 42 U.S.C 4332(2)(C) PL 91-910
- Clean Air Act, as amended, 42 U.S.C 1857 PL 95
- Federal Aid Highway Act of 1970, 23 U.S.C 109(h)(i)(j)
- Energy Policy Act, 42 U.S.C 15801
- Safe, Accountable, Flexible, Efficient Transportation Equity Act: A Legacy for Users (SAFETEA-LU)
- Transportation Conformity Regulations, 40 CFR Parts 51 (Implementation), 81 (Designations), and 93 (Transportation Conformity)
- Statewide Transportation Planning Regulations, 23 CFR Part 450
- Interim Guidance on Air Toxic Analysis in NEPA Documents FHWA Guidance Memorandum – February 3, 2006

- Memorandum of Agreement with FWHA Regarding Streamlining Project Level Carbon Monoxide Air Quality Studies, 2009
- Virginia Air Pollution Control Law
- State Regulation for Transportation Conformity, 9 VAC 5 Chapter 151

#### **Water Quality Permits**

- National Environmental Policy Act, 42 U.S.C 4321-4347
- Fish and Wildlife Coordination Act ,16 U.S.C 661-666 PL 93-205
- Clean Water Act, 33 U.S.C 1251-1376
- Rivers and Harbors Act of 1899, 33 U.S.C. 403
- Section 106 of the National Historic Preservation Act, 16 U.S.C. 470f
- Executive Order 11988, Floodplain Management
- Executive Order 11990, Protection of Wetlands
- Virginia General Permit, Code of Virginia, 28.2-103 and 28.2-1203
- Coastal Zone Management Act, 16 U.S.C 1451-1465
- Endangered Species Act, 16 U.S.C 1531-1544
- Tennessee Valley Act of 1933, 16 U.S.C. 831
- Virginia Stormwater Management Program 2005
- Virginia Water Protection Permit Regulations, Title 62.1-44.15.5
- Wild and Scenic Rivers Act, 16 U.S.C. 1278
- Virginia Scenic Rivers Act, Code of Virginia, 10.1-400 to 418
- Virginia Endangered Plant and Insect Species Act, Code of Virginia, 3.1-1020 to 1030
- Virginia Department of Game and Inland Fisheries manages endangered and threatened fish and wildlife (except insects) in Virginia, Code of Virginia, 29.1-564
- Federal Guidance for the Establishment, Use, and Operation of Mitigation Banks (1995)
- Virginia Erosion and Sediment Control Law and Regulations, Code of Virginia 10.1-561 et seq.

- Chesapeake Bay Preservation Act, Code of Virginia, 10.1-2100 to 2116
- Virginia Cave Protection Act, July 1979, as amended, July 1984, Code of Virginia 10.1-1000 to 1008
- Natural Area Preserves Act, Code of Virginia, 10.1-208 to 217

#### **Threatened and Endangered Species**

- Endangered Species Act, 16 U.S.C 1531-1544
- National Environmental Policy Act, 42 U.S.C 4321-4347
- Fish and Wildlife Coordination Act ,16 U.S.C 661-666 PL 93-205
- Clean Water Act, 33 U.S.C 1251-1376
- Rivers and Harbors Act of 1899, 33 U.S.C. 403
- Executive Order 11988, Floodplain Management
- Executive Order 11990, Protection of Wetlands
- Coastal Zone Management Act, 16 U.S.C 1451-1465
- Tennessee Valley Act of 1933, 16 U.S.C. 831
- Wild and Scenic Rivers Act, 16 U.S.C. 1278
- Federal Guidance for the Establishment, Use, and Operation of Mitigation Banks (1995)
- Migratory Bird Treaty Act 16 U.S.C Sections 703-712
- Bald and Golden Eagle Protection Act RIN 1018-AV11
- Virginia Stormwater Management Program 2005
- Virginia Water Protection Permit Regulations, Title 62.1-44.15.5
- Virginia Scenic Rivers Act, Code of Virginia, 10.1-400 to 418
- Virginia Endangered Plant and Insect Species Act, Code of Virginia, 3.1-1020 to 1030
- Virginia Department of Game and Inland Fisheries manages endangered and threatened fish and wildlife (except insects) in Virginia, Code of Virginia, 29.1-564
- Virginia Erosion and Sediment Control Law and Regulations, Code of Virginia 10.1-561 et seq.

- Virginia General Permit, Code of Virginia, 28.2-103 and 28.2-1203
- Chesapeake Bay Preservation Act, Code of Virginia, 10.1-2100 to 2116
- Virginia Cave Protection Act, July 1979, as amended, July 1984, Code of Virginia 10.1-1000 to 1008
- Natural Area Preserves Act, Code of Virginia, 10.1-208 to 217

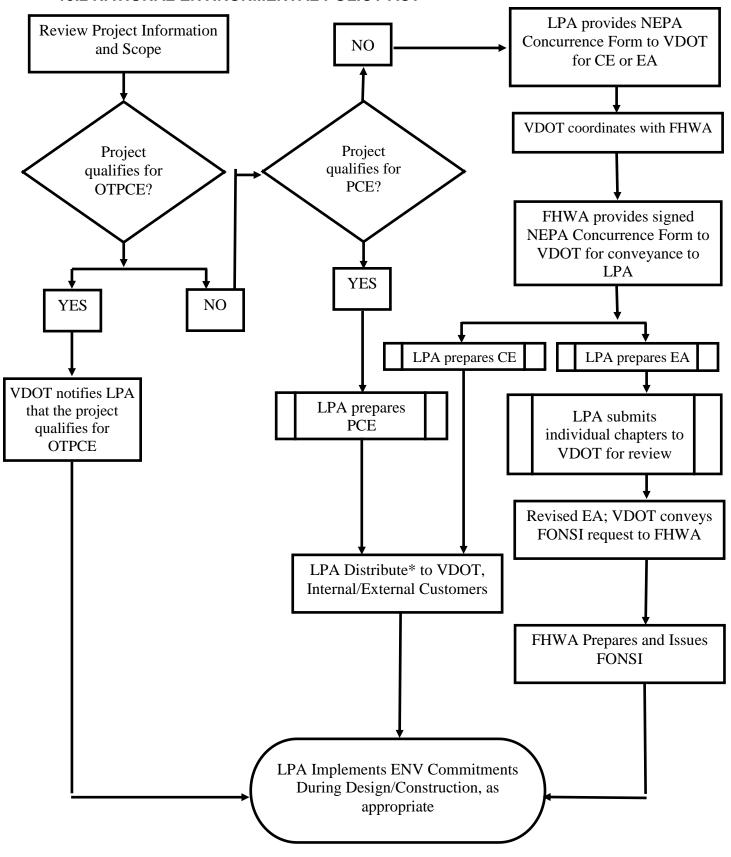
#### **Hazardous Materials**

- Resource Conservation and Recovery Act of 1976 (RCRA), 42 U.S.C 6901-6991k
- Hazardous and Solid Waste Amendments (HSWA) of 1984
- Emergency Planning and Community Right to Know Act (EPCRA), 40 CRF 355
- Comprehensive Environmental Response Compensation and Liability Act (CERCLA), 40 CFR 300 et seq. and 29 CFR 1910
- Superfund Amendments and Reauthorization Act (SARA), 40 CFR 171-180
- Hazardous Materials Transportation Act (HMTA), 49 CFR 171-180
- Occupational Safety and Health Act of 1970, 29 U.S.C 651-678
- Federal Water Pollution Control Act, PL 101-508, 1388 et seg.
- Clean Water Act of 1977 and Safe Drinking Water Act of 1974, 40 CFR 104 et seq.
- Clean Air Act, 42 U.S.C 7401-7671q
- Toxic Substances Control Act (TSCA), 40 CFR 761
- Virginia Hazardous Waste Management Regulation, 9 VAC 25-31-10 et seq. and 9 VAC 25-260 et seq.
- Virginia Solid Waste Management Regulations, 9 VAC 20-80 et seq.
- Virginia Water Control Board Regulations, 9 VAC 25-91-10 et seq. and 25-280-10 et seq.
- National Environmental Policy Act of 1969, 42 U.S.C 4321-4347
- Federal Insecticide, Fungicide and Rodenticide Act (FIFRA), 7 U.S.C 136 et seg.

# 15.2 - NATIONAL ENVIRONMENTAL POLICY ACT (NEPA) COMPLIANCE

| 15.2.1 | <u>Introduction</u>                               |
|--------|---|
| 15.2.2 | <u>Applicability</u>                              |
| 15.2.3 | NEPA Concurrence                                  |
| 15.2.4 | Categorical Exclusions                            |
|        | 15.2.4.1 Programmatic Categorical Exclusions (PCE |
|        | 15.2.4.2 Categorical Exclusions (CE)              |
|        | 15.2.4.3 Submitting the PCE/CE                    |
| 15.2.5 | Environmental Assessments (EA)                    |
| 15.2.6 | <u>Documentation</u>                              |
| 15 2 7 | References  |

#### 15.2 NATIONAL ENVIRONMENTAL POLICY ACT



#### 15.2.1 Introduction

This section provides a general overview of the National Environmental Policy Act (NEPA) and the process an LPA must follow to ensure successful completion of the NEPA process. By regulation, FHWA retains NEPA approval authority on federallyfunded projects, requiring that VDOT oversee compliance with NEPA on its behalf, even if a project is administered by a local government. So, while the LPA is responsible for performing all necessary environmental investigations and for preparing all necessary documentation demonstrating their project's compliance with NEPA, the FHWA provides all approvals for the NEPA action. As such, close coordination among the LPA, the VDOT Project Coordinator, and the VDOT District Environmental Section is extremely important during the NEPA process to ensure that FHWA's approval is obtained and project delays are avoided. LPAs are advised that in order for FHWA to issue a NEPA decision the project must be fiscally constrained, demonstrating that a subsequent phase of the project is funded (right-of-way and/or construction) and that the project is properly programmed in the Statewide Transportation Improvement Program (STIP) and the local Transportation Improvement Program (TIP). For more information about fiscal constraint requirements, please contact the VDOT Project Coordinator.

Transportation projects differ in type, size, complexity, and potential to impact the environment. Transportation project impacts on the natural and human environment can vary from very minor to significant. To account for the variability of project impacts, three basic "classes of action" are allowed and determine how compliance with NEPA is carried out and documented:

 <u>Categorical Exclusions (CEs)</u> are issued for actions that do not individually or cumulatively have a significant effect on the environment. Typically, CEs can be concluded within six to nine months' time. There are also project categories that may be addressed as Programmatic Categorical Exclusions (PCEs). Typically, PCEs can be concluded in three months or less. Most LPA administered projects qualify as PCEs.

- An Environmental Assessment (EA) is prepared for actions in which the significance of the environmental impact is not clearly established. EAs are also often required for large projects on new location and those for which a federal land management agency (e.g. National Park Service) must convey property. Depending on project scope, EAs can be build/no-build where a single build concept is evaluated along with the no-build alternative or multi-alternative where multiple build concepts and the no-build alternative are evaluated. The decision as to the type of EA that is required is decided through coordination with VDOT, FHWA, and other agencies when applicable. Should environmental analysis and interagency review during the EA process conclude that a project has no significant impact on the quality of the environment, a Finding of No Significant Impact (FONSI) is issued. A FONSI must be issued within 1 year of signature on the NEPA Concurrence Form, and the EA shall be no more than 75 pages (not including appendices).
- An <u>Environmental Impact Statement (EIS)</u> is prepared for projects where it is known
  that the action will have a significant effect on the environment. EIS documents
  routinely take several years to complete. The conclusion of the EIS process is the
  issuance of a Record of Decision (ROD). A ROD must be issued within two years of
  the Notice of Intent, and the Final EIS shall be 150 pages or fewer (300 pages or fewer
  for proposals of unusual scope or complexity).

The sections that follow focus on the requirements for PCEs, CEs, and Build/No-Build EAs. EISs and Multi-Alternative EAs are not discussed here as they require the creation of a detailed scope of services outlining specific actions and requirements of both VDOT and the LPA. The scope of services is to be documented in Appendix B of the Project-specific Administration Agreement detailing VDOT management of the NEPA document and the support to be provided by the LPA, including but not limited to permit sketches, traffic counts, design plans, and hazardous materials investigations.

#### 15.2.2 Applicability

All federal-aid projects and projects developed to qualify for federal-aid.

Note: Projects which are non-federal-aid or developed to qualify for federal-aid but involve a federal action by another federal agency other than FHWA (such as a federal permit or use of federal property) require compliance with NEPA; however, VDOT does not provide oversight or have approval authority for actions required by other federal agencies (e.g. USACE).

# Transportation Enhancement/Alternatives Projects

In 2008, the Department instituted a policy wherein VDOT District Environmental staff would prepare the NEPA environmental document, as described below, for TAP projects initiated in 2008 and later. This means that for any "new" project awarded federal Transportation Enhancement / Alternatives funds for the first time in June 2008 or later, VDOT will provide the required NEPA document and conduct the coordination needed to complete it (i.e. the PCE or CE). Note that this is considered part of VDOT's project expenses and as such, is an eligible project charge.

For these projects, the Department is only performing the basic coordination and preparing the required NEPA document. There may be cases requiring the sponsor to provide some additional coordination or investigation in order to obtain the necessary final environmental clearances and required permits. For example, the sponsor may be directed to conduct additional environmental studies by the regulatory agencies such as limited archaeological surveys, wetland/stream delineations, or threatened and endangered species clearance (including Section 7 consultation if applicable). The sponsor is responsible for completing this work (above the basic coordination) or for obtaining qualified professionals to perform the work.

Where VDOT prepares the environmental document, the sponsor is still responsible for obtaining any required permits and for complying with, and/or enforcing any environmental commitments identified in the NEPA document.



NEPA does not apply to state-funded projects. For information on requirements for state-funded projects please see <u>Section 15.3</u>.

#### 15.2.3 NEPA Concurrence

Prior to the initiation of environmental studies, the LPA must submit a NEPA Concurrence Form to the VDOT Project Coordinator. It is recommended that the LPA discuss the NEPA class of action with the VDOT District Environmental Manager (or designee) when completing this form.



It is important to remember that only CEs and EAs require preparation of a NEPA Concurrence Form; PCEs do <u>not</u>.

Per agreement with FHWA, VDOT requires the use of a standardized <u>NEPA</u> Concurrence Form.

Please contact your respective VDOT District Environmental Section for guidance as to how to complete the NEPA Concurrence Form.

# VDOT Responsibilities:

- After receiving the NEPA Concurrence Form, the VDOT Project Coordinator will forward it to the District Environmental Manager (or designee) for review.
- Assuming the form is complete, the VDOT District Environmental
   Manager (or designee) will request FHWA's concurrence within five (5)
   business days of receipt. The District Environmental Manager (or
   designee) will provide FHWA's concurrence to the VDOT Project
   Coordinator for conveyance to the LPA.
- If the form is incomplete, the District Environmental Manager (or designee) will notify the VDOT Project Coordinator, who will request additional information from the LPA and facilitate further consultations, if necessary.

 The District Environmental Manager (or designee) will upload the approved NEPA Concurrence Form into CEDAR.

#### 15.2.4 Categorical Exclusions

#### 15.2.4.1 Programmatic Categorical Exclusions (PCE)

There are a variety of project types which may qualify for the preparation of a Programmatic Categorical Exclusion. Attachments A and B of the 2017 VDOT-FHWA Programmatic Agreement Regarding the Processing of Actions Classified as Categorical Exclusions for Federal-Aid Highway Projects lists the PCE project categories; and Attachment C lists the PCE Documentation Qualifying Thresholds for use of the PCE. While it is recommended that the LPA familiarize themselves with the project categories and qualifying conditions in the agreement, ultimately, the VDOT is responsible to FHWA for that determination per the agreement. The LPA should contact their respective VDOT District Environmental Manager (or designee) to discuss whether or not their project qualifies for a PCE, and if so, under what category. It is, however, the LPA's responsibility to ensure—through research, investigation, and coordination with various regulatory agencies—that the project does not meet any of the conditions listed in Attachment C of the 2017 Programmatic Agreement.

Moreover, the criteria outlined on the standardized PCE form must be supported by the LPA with appropriate documentation.



Per agreement with FHWA, VDOT requires the use of a standardized **PCE** form.

Please contact your respective District Environmental Manager (or designee) for guidance as to how to complete the PCE Form. In addition, VDOT has coordinated several One-Time Programmatic Categorical Exclusions (OTPCEs) with FHWA for projects that are of limited scope and are known to have no environmental impacts, such as pavement markings or signal head replacements. LPAs should contact the VDOT District Environmental Manager (or designee) for

a determination as to whether or not their project qualifies for an OTPCE. If it does, then NEPA will be satisfied without further environmental review.

#### 15.2.4.2 Categorical Exclusions (CE)

According to the 2017 Agreement, if any of the conditions listed in Appendix C: *VDOT CE Determination Qualifying Thresholds* are true, then the project does not qualify for a PCE, and a CE must be prepared.



Per agreement with FHWA, VDOT requires the use of a standardized <u>CE</u> form.

Please contact your respective District Environmental Manager (or designee) for guidance as to how to complete the CE Form.

#### 15.2.4.3 Submitting the PCE/CE

The LPA must submit a draft PCE or CE, along with the supporting documentation, to the VDOT Project Coordinator for environmental quality assurance review by the District Environmental Manager (or designee).

VDOT concurrence with the completed PCE or CE and supporting documentation must be received prior to release for public availability, or posting of a willingness to hold a public hearing, and prior to Right-of-Way Authorization.

VDOT will require a minimum of five (5) business days for a quality assurance review of a PCE. CEs require additional review time. Once the CE is submitted to FHWA, they have seven (7) calendar days to raise any objections or request any changes to the CE. If FHWA does not have any concerns, they will provide a Documentation of FHWA Review to the District Environmental Manager who will convey it to the LPA via the VDOT Project Coordinator, and upload it into CEDAR.

The LPA will address any comments received, and will submit a final PCE or CE, preferably an electronic copy, to the VDOT Project Coordinator.

#### VDOT Responsibilities:

- During PCE/CE development, the VDOT Project Coordinator and the District Environmental Manager (or designee) may provide support to the LPA as requested, to ensure that a quality PCE/CE will be submitted to FHWA.
- The VDOT Project Coordinator will forward the completed PCE/CE to the VDOT District Environmental Manager for an environmental quality assurance review.
- Typically for a PCE, the District Environmental Manager (or designee)
  will provide a concurrence, or make a request for additional
  information, within five (5) business days of receipt. This includes a
  three-day environmental quality assurance review by the District
  Environmental Manager (or designee) and an additional two-day
  environmental quality control review by VDOT Central Office
  Environmental Division.
- Typically for a CE, the District Environmental Manager (or designee) will provide a concurrence, or make a request for additional information, within 10 business days of receipt. This includes a three-day environmental quality assurance review by the District Environmental Manager and an additional three-day environmental quality control review by VDOT Central Office Environmental Division. When additional review time or consultation with the LPA is necessary, the District Environmental Manager (or designee) will promptly notify the VDOT Project Coordinator and the LPA.
- The District Environmental Manager (or designee) will provide the VDOT Project Coordinator with FHWA's approval (i.e. the

Documentation of FHWA Review form) of the CE for conveyance to the LPA.

- The District Environmental Manager (or designee) will upload the NEPA document and all supporting materials, including FHWA's approval, into CEDAR including any commitments identified in the document.
- VDOT will conduct random reviews to confirm LPA implementation process for all environmental commitments.

#### 15.2.5 Build/No-Build Environmental Assessments (EA)

Because of the complexity involved with the preparation of a build/no-build EA, it is very important that the LPA coordinate closely with their respective VDOT District Environmental Manager (or designee) throughout its development.

To ensure concurrence with the Purpose & Need (P/N) and the Alternatives
Analysis sections of the documents, FHWA per agreement, requires these
portions of the EA be submitted for review as they are completed. This early
review by VDOT and FHWA will expedite the overall approval process for the EA.

For additional guidance on the development of an EA, click <a href="here.">here.</a>

Per agreement with FHWA, VDOT requires the use of a standardized outline for EAs. The standardized outline, including guidance on completing the outline, can be found <a href="here">here</a>. The District Environmental Manager (or designee) can provide examples of build/no-build Environmental Assessments for assistance with content and formatting. The LPA should note that VDOT allows no consultant logos in NEPA documentation.

The LPA must submit the build/no-build EA, which has addressed any comments on the P/N and Alternative Analysis sections, along with supporting documentation, to the VDOT Project Coordinator. Supporting documentation for the EA

may include technical reports for cultural resources studies, natural resources studies, air quality and noise analyses, hazardous materials investigations, and agency coordination letters. Technical reports in support of the EA should be submitted to the VDOT Project Coordinator when they are completed (i.e. final drafts) for environmental quality assurance and control reviews by VDOT Environmental Staff.

EAs require a minimum of 10 business days for an environmental quality assurance and control reviews; five (5) business days for the District Environmental Manager and five (5) business days for VDOT's Environmental Division in Central Office. Complex and more detailed EAs may require additional review time. Once VDOT submits the EA to FHWA, they have 21 calendar days to raise any objections or request any changes to the EA. If FHWA does not have any concerns, they will provide an electronic copy of a signed cover sheet for public availability to the District Environmental Manager (or designee) for conveyance to the LPA via the VDOT Project Coordinator.

The LPA will address comments provided, if necessary, and will submit the updated EA, including an electronic copy, to the VDOT Project Coordinator.



Additional information about the public involvement process can be found in Chapter 12 of the LAP Manual and VDOT's Public Involvement Manual.

After the public hearing, the LPA will prepare a letter addressing revisions to the EA as a result of public comment, design changes or additions, etc. and provide it and a request for a Finding of No Significant Impact (FONSI) to the VDOT Project Coordinator for environmental quality assurance review by the District Environmental Manager (or designee) before final submission to FHWA. FHWA has 14 calendar days to raise any objections or request additional changes to the Revised EA. If they do not have any concerns, FHWA will provide a FONSI to the VDOT. Once FHWA's FONSI has been received, the District Environmental Manager (or designee) will forward an electronic copy to the VDOT Project Coordinator for conveyance to the LPA.

#### VDOT Responsibilities:

- During the development of the build/no-build EA, the VDOT Project
  Coordinator and the District Environmental Manager (or designee) may
  provide support to the LPA as requested, to ensure that a quality EA
  will be submitted to FHWA.
- The VDOT Project Coordinator will forward the completed draft P/N section, Alternatives Analysis section, and build/no-build EA to the District Environmental Manager (or designee) for environmental quality assurance and control reviews.
- For most reviews, the District Environmental Manager (or designee)
  will provide a concurrence or comments/request for additional
  information within 10 business days of receipt. When additional review
  time or consultation with the LPA is necessary, the District
  Environmental Manager (or designee) will promptly notify the VDOT
  Project Coordinator and LPA.
- The District Environmental Manager (or designee) will provide the VDOT Project Coordinator with FHWA's FONSI for conveyance to the LPA.
- The District Environmental Manager (or designee) will upload the build/no-build EA and all supporting materials, and especially the FONSI, into CEDAR including any environmental commitments identified in the FONSI.
- VDOT will conduct random reviews to confirm LPA implementation process for all environmental commitments.

#### 15.2.6 Documentation

The creation and preservation of an administrative record, consisting of documents, studies, correspondence, and project materials that support the NEPA decision-making process, is an equally important aspect of compliance. The LPA will provide VDOT with

copies of all documentation that supports and/or demonstrates their project's compliance with applicable laws, regulations, and executive orders. A complete and comprehensive administrative record is essential for the project file, as well as to provide evidentiary support for audits and litigation. The American Association of State Highway and Transportation Officials (AASHTO) has published <u>Maintaining a Project File and Preparing an Administrative Record</u> for a NEPA Study which provides an excellent discussion on maintaining and preparing an administrative record for environmental compliance.

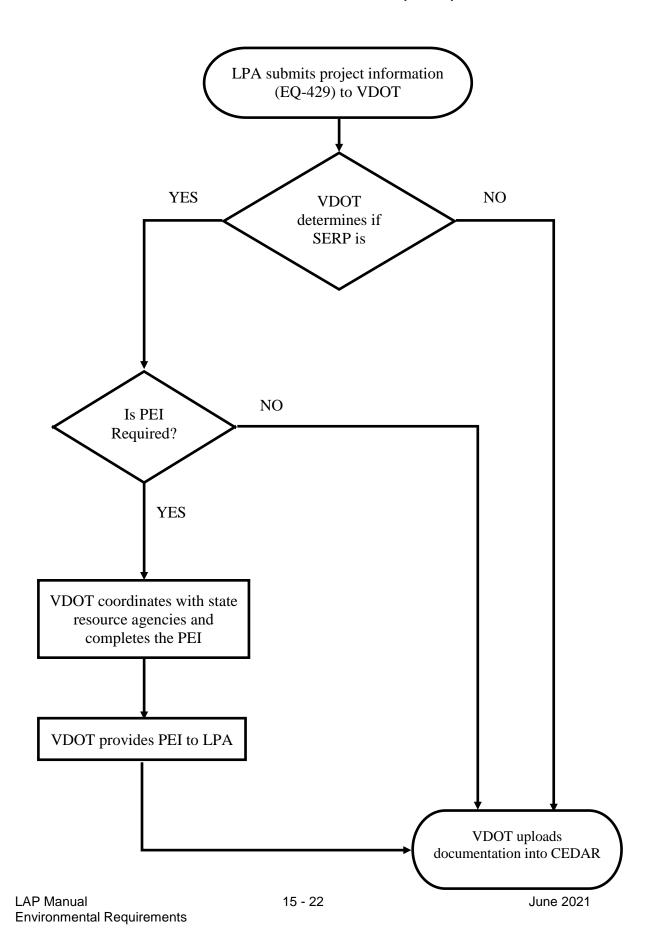
#### 15.2.7 References

- NEPA Concurrence Form
- PCE Form
- CE Form
- Environmental Assessment Outline and Guidance

# 15.3 - STATE ENVIRONMENTAL REVIEW PROCESS (SERP)

- 15.3.1 Introduction
- 15.3.2 Applicability
- 15.3.3 <u>SERP Coordination Process</u>
- 15.3.4 References

# 15.3 STATE ENVIRONMENTAL REVIEW PROCESS (SERP)



#### 15.3.1 Introduction

The Code of Virginia (§ 10.1-1188.) directs the Secretaries of Natural Resource and Transportation to establish procedures for review and comment on highway construction projects. The Memorandum of Agreement (MOA) between these Secretariats implemented a streamlined process for accomplishing this, known as the State Environmental Review Process (SERP).

The SERP affords Virginia state natural and historic resource agencies an opportunity to comment on a transportation construction project in its early stages of development. During SERP, these agencies provide information relative to the environmental resources they oversee, and offer comments to be considered as the project moves forward. The information and comments received from these agencies during SERP are compiled into a Preliminary Environmental Inventory (PEI) by the District Environmental Manager (or designee) for conveyance to the LPA via the VDOT Project Coordinator. Although the PEI contains important environmental information that can be used by the LPA in project planning and development, it is preliminary and does not encompass all of the environmental resources that could be affected by a project or all of the environmental requirements that will need to be met prior to constructing it.



The PEI is solely a preliminary environmental inventory, and does not take the place of direct coordination with state/federal regulatory agencies.

# 15.3.2 Applicability

The State Environmental Review Process (SERP) only applies to state-funded projects, where the total cost is \$500,000 or more (PE, RW, CN).

#### 15.3.3 SERP Coordination Process



For projects meeting the above criteria, once the Project Administration

Agreement is completed and after the preliminary project scope is determined,

the LPA will submit to the VDOT Project Coordinator a <u>Project Early Notification Form</u> (EQ-429) and a topographic map depicting the project limits to the VDOT Project Coordinator. The project information contained in the form should be comprehensive, including all potential project features even if it has not yet been determined that those features will be part of the project. The VDOT Project Coordinator will upload the EQ-429 and topographic map into CEDAR.



Project information should be comprehensive, including all potential project features.

The VDOT Project Coordinator will then coordinate with the District Environmental Manger (or designee) to determine whether or not SERP applies, and if so, whether or not a Preliminary Environmental Inventory (PEI) must be prepared for the project. The VDOT Project Coordinator will notify the LPA of the District Environmental Manager's (or designee's) decision in writing within five (5) days of the receipt of the EQ-429, copying the District Environmental Manager (or designee) on this communication. If the project is exempt from the preparation of a PEI, there will be no further communication from the District Environmental Manager (or designee) regarding SERP.

Even if a project is determined to be PEI-exempt, the LPA is still required to obtain any environmental clearances necessary for compliance with state/federal regulatory requirements.

If a project requires the preparation of a PEI, the District Environmental Manager (or designee) will contact state resource agencies on the behalf of the LPA, providing them with the EQ-429 and topographic map submitted to the VDOT Project Coordinator by the LPA. After receiving initial comments from the state resource agencies, the District Environmental Manager (or designee) will consolidate them into a draft PEI and circulate it to the state resource agencies for a final review. Assuming no additional comments are received, the District Environmental Manager (or designee) will transmit the final PEI to the VDOT Project Coordinator for conveyance to the LPA. LPAs are advised that the PEI is not an environmental clearance, but instead only a preliminary

inventory of known environmental resources and issues. It is the LPA's responsibility to conduct additional studies and coordination as needed to obtain all necessary environmental clearances for a project. The VDOT Project Coordinator will upload all PEI documentation into ProjectWise, and the District Environmental Manager (or designee) will upload it into CEDAR. An example of a PEI is found here.

The PEI will not include comments from federal resource agencies (such as US Fish and Wildlife Service) nor will it provide information on specific water quality permitting requirements.

SERP is typically completed in less than 60 calendar days from the receipt of the EQ-429. As per the 2001 MOA, state resource agencies have 30 calendar days to provide initial comments to the VDOT for the draft PEI, and an additional 15 calendar days to review it.

For state-funded, locally-administered projects, the District Environmental Manager's (or designee's) role is limited to the coordination of the PEI with state resource agencies, and the transmission of the final PEI to the VDOT Project Coordinator for conveyance to the LPA. The LPA is responsible for complying with all applicable environmental requirements, and evidencing their due diligence through their completion and submission of <a href="Appendix 5-A">Appendix 5-A</a> (Certification Form for State Funded Projects) to the VDOT Project Coordinator. For more information on state-funded projects, see <a href="Chapter 5">Chapter 5</a>.

#### VDOT Responsibilities:

- The VDOT Project Coordinator will enter the Project Early Notification
   Form (EQ-429) into CEDAR.
- The VDOT Project Coordinator will coordinate with the District Environmental Manager (or designee) to determine whether or not SERP applies, and if so, whether or not the project requires the preparation of a PEI.

- The District Environmental Manager (or designee) will provide a
  determination, including PEI exemption, to the VDOT Project
  Coordinator within 5 business days of the Project Early Notification
  Form (EQ-429) having been entered into CEDAR. The VDOT Project
  Coordinator will notify the LPA of this determination in writing, copying
  the District Environmental Manager (or designee).
- If a PEI is required, then the District Environmental Manager (or designee) will coordinate with state resource agencies and provide a completed PEI to the VDOT Project Coordinator for conveyance to the LPA.
- The VDOT Project Coordinator and District Environmental Manager (or designee) will upload all relevant project materials and documentation into ProjectWise and CEDAR respectively.

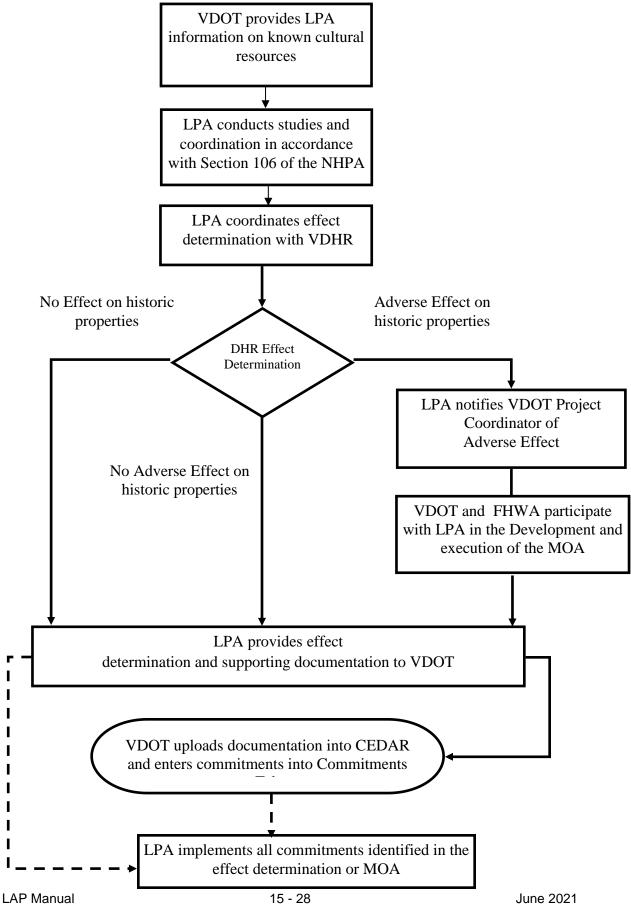
#### 15.3.4 References

- Project Early Notification Form (EQ-429)
- Preliminary Environmental Inventory (example)

# **15.4 - CULTURAL RESOURCES**

| 15.4.1 | Introduction                     |
|--------|----------------------------------|
| 15.4.2 | <u>Applicability</u>             |
| 15.4.3 | Section 106 Coordination Process |
| 15.4.4 | Effect Determinations            |
| 15.4.5 | Memorandum of Agreement          |
| 15.4.6 | Post Consultation/Construction   |
| 15.4.7 | VDHR Permits                     |
| 15.4.8 | References                       |

### 15.4 CULTURAL RESOURCES



Environmental Requirements

#### 15.4.1 Introduction

A cultural resource review, performed in accordance with Section 106 of the National Historic Preservation Act (NHPA), is required for any federally-funded or federally-eligible locality-administered project. The regulations that implement Section 106 (36 CFR Part 800) provide the process steps for considering the effects of an undertaking on historic properties. This process must be conducted in consultation with the State Historic Preservation Office (SHPO; in Virginia, the director of the Virginia Department of Historic Resources), federally recognized Indian tribes, representatives of local government, other interested parties, the general public, and in some cases, the Advisory Council on Historic Preservation (ACHP), which is the federal entity that oversees implementation of Section 106.

Historic properties are buildings, structures, objects, districts, and sites (i.e. cultural resources) that are listed in, or eligible for listing in the National Register of Historic Places (NRHP).

The major steps in the Section 106 process are:

- (1) Identification of consulting parties;
- (2) Definition of the Area of Potential Effects (APE), which is the geographic area within which a project may directly or indirectly cause changes in the character or use of historic properties;
- (3) Identification of historic properties within the APE:
- (4) Assessment of project effects on historic properties;
- (5) Consideration of alternatives or modifications to project design that would avoid or minimize adverse effects; and
- (6) Resolution of any remaining adverse effects through the federal agency's execution of a Memorandum of Agreement with the SHPO and other parties.

For federal-aid transportation projects in Virginia, the Section 106 process is used to meet the requirements of the National Environmental Policy Act (NEPA) for ensuring that historic preservation is given appropriate consideration in project planning and development. The Virginia Department of Historic Resources (VDHR) maintains a <a href="https://www.website">website</a> that contains valuable information regarding cultural resource coordination requirements.

# 15.4.2 Applicability

- The requirements of this chapter are applicable to federal-aid projects and projects developed as federally eligible. They are also applicable to state and/or locally funded projects with federal permits or land conveyance by a federal land management agency.
- In the event that a project is entirely state and/or locally funded with no federal permits, the LPA should consult with the District Environmental Manger (or designee) to define necessary procedures for consultation with the VDHR.

#### 15.4.3 Section 106 Coordination Process

The District Environmental Manager (or designee) will provide information on known cultural resources within the vicinity of the project obtained from the VDHR's Virginia Cultural Resource Information System (VCRIS) to the LPA. After receiving this information, the LPA, on the behalf of FHWA, is responsible for identifying *consulting parties*; defining the APE; conducting technical studies needed to identify historic properties within the APE; assessing the project's effects on historic properties; and coordinating these findings with VDHR and *consulting parties*.

Pursuant to 36 CFR 800.2 (c), consulting parties include the SHPO (Virginia Department of Historic Resources); Indian tribes and Native Hawaiian organizations; representatives of local governments; applicants for Federal assistance permits, licenses and other approvals; and certain individuals and organizations with a

demonstrated interest in the undertaking. Consultation with Indian tribes must recognize the unique government-to-government relationship between the Federal government and tribes. Thus, the LPA may not consult directly with tribes on behalf of FHWA. Instead, the LPA must request that FHWA contact potentially interested tribes to determine whether they wish to participate in Section 106 consultation.

The LPA can begin coordination with VDHR as soon as they have developed a project scope.

#### 15.4.4 Effect Determinations

The LPA is required to provide the VDOT Project Coordinator copies of the technical reports prepared to document the identification of historic properties (one paper copy and two electronic copies (CD/DVD) in PDF format) and written correspondence between the LPA and VDHR, providing VDHR's concurrence with the LPA's findings and effect determination.

The outcome of coordination with VDHR will be one of three possible effect determinations: No Historic Properties Present or Affected; No Adverse Effect on Historic Properties (with or without conditions), or; Adverse Effect on Historic Properties. When VDHR has imposed conditions on a project to reach a determination of No Adverse Effect (e.g. the LPA's future coordination of detailed project plans with VDHR), the LPA must provide written documentation of its acceptance of those conditions to the VDHR and the VDOT Project Coordinator. When the effect is adverse, a Memorandum of Agreement (MOA) to resolve adverse effects must be executed.

The LPA should be mindful that an Adverse Effect determination will require preparation of a CE, rather than a PCE, to comply with NEPA.

Additionally, the LPA should consider whether an historic property may also require preparation of a Section 4(f) evaluation (see 15.5).

#### 15.4.5 Memorandum of Agreement

The LPA must notify the VDOT Project Coordinator that their project will have an Adverse Effect on historic properties. VDOT and FHWA must participate with the LPA and VDHR in the development and execution of the MOA. The US Army Corps of Engineers (USACE) or Tennessee Valley Authority (TVA) may also participate for projects with federal permits, or may designate FHWA lead federal agency for Section 106. The District Environmental Manager (or designee) can provide the LPA template language for the MOA.

#### 15.4.6 Post Consultation/Construction

The LPA is required to implement all commitments to avoid, minimize, or mitigate effects on historic properties during design and/or construction as agreed to with VDHR as conditions of the effect determination. The LPA must provide the VDOT Project Coordinator with documentation identifying all NEPA project commitments. The LPA is required to maintain project files demonstrating that all project commitments (not just NEPA commitments) have been implemented and completed prior to project completion. VDOT will conduct random reviews to confirm an implementation process is in place and being followed.

If any design changes occur which affect the project scope reviewed by VDHR, the LPA must re-coordinate with VDHR and provide the VDOT Project Coordinator with documentation of this coordination, especially any validated, updated, or revised effect determinations. The VDOT Project Coordinator will forward this documentation to the District Environmental Manager (or designee). If previously unidentified archaeological sites are encountered during project construction, the LPA must address these in accordance with Section 107.16(d) of the VDOT's *Road and Bridge Specifications* and 36 CFR 800.13.

#### 15.4.7 VDHR Permits

In order to conduct archaeological testing or excavations within stateowned right of way, the LPA must first secure a permit from the Virginia
Department of Historic Resources pursuant to §10.1-2302 of the Code of Virginia.

The application form for a permit can be found on VDHR's website.

### **VDOT** Responsibilities:

- The VDOT Environmental Manager (or designee) will provide the LPA information on known cultural resources within the vicinity of the project as obtained from the VDHR's VCRIS.
- The District Environmental Manager (or designee) will participate as a consulting party during the development of any MOA among the LPA, FHWA, and VDHR, and the Environmental Division Director will be a signatory to the MOA.
- Before the NEPA document can be completed, the VDOT Project Coordinator must receive from the LPA and provide to the District Environmental Manager (or designee) copies of technical reports; written correspondence between the LPA and VDHR, including VDHR's concurrence with the LPA's findings and effect determination; and the MOA (when the effect is adverse). The District Environmental Manager (or designee) will upload these documents into CEDAR and forward one paper and one pdf copy of any technical report to the Cultural Resources Program Manager in Central Office.
- The VDOT Project Coordinator must receive from the LPA documentation that the LPA has completed all cultural resources commitments and forward this documentation to the District Environmental Manager (or designee), who will upload it into CEDAR.

VDOT will conduct random reviews to confirm LPA implementation process for all environmental commitments.

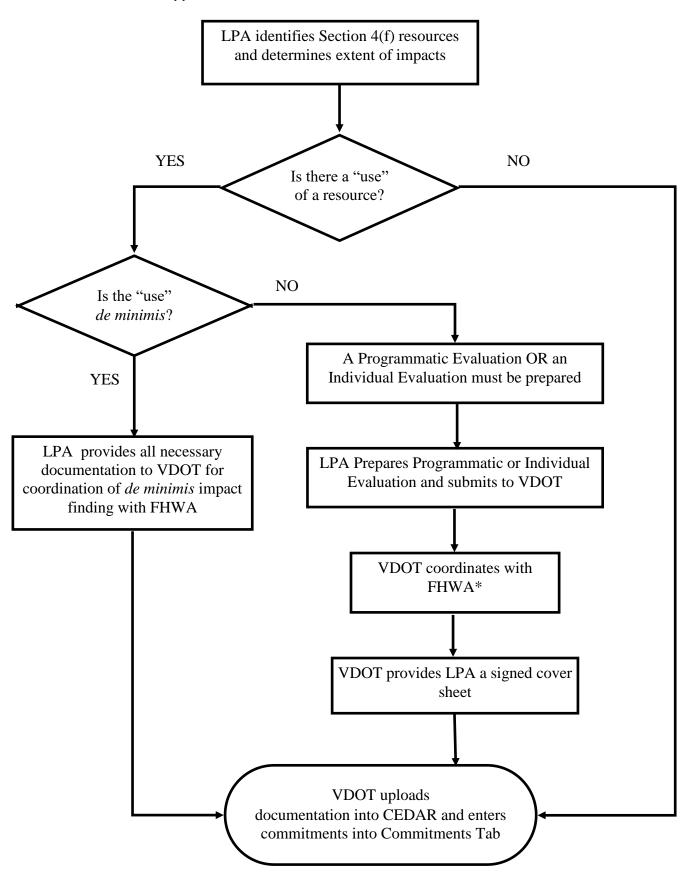
### 15.4.8 References

- Advisory Council on Historic Preservation Section 106 Overview
- Virginia Department of Historic Resources, Review and Compliance Division
- VDHR's Guidelines for Conducting Historic Resources Survey in Virginia
- VDHR's Virginia Cultural Resource Information System

# 15.5 - SECTION 4(F) EVALUATIONS

- 15.5.1 <u>Introduction</u>
- 15.5.2 Applicability
- 15.5.3 Section 4(f) Coordination Process
- 15.5.4 References

# 15.5 SECTION 4(f) EVALUATIONS



#### 15.5.1 Introduction

Section 4(f) of the Department of Transportation Act (DOT Act) of 1966 stipulates that the Federal Highway Administration (FHWA) and other DOT agencies cannot approve the use of land from publicly owned parks, recreational areas, wildlife and waterfowl refuges, or public and private historic properties that are on or eligible for the National Register for transportation projects unless the following conditions apply:

- There is no feasible and prudent avoidance alternative to the use of land; and the action includes all possible planning to minimize harm to the property resulting from use; OR
- The FHWA determines that the use of the property will have a minor impact.

The laws and regulations governing Section 4(f) and its implementation by the FHWA include Title 49 U.S.C. Section 303, Title 23 U.S.C. Section 138, Technical Correction to Final Rule on Section 4(f), Final Rule on Section 4(f), and 23 CFR 774

# 15.5.2 Applicability

• The requirements outlined in this section apply to all federal-aid projects and projects developed to qualify for federal aid.

# 15.5.3 Section 4(f) Coordination Process

Potential 4(f) resources should be identified early on in the project development process, during pre-scoping, scoping, or preliminary environmental review. The District Environmental Manager (or designee) can assist the LPA with the identification of 4(f) resources in the vicinity of their project, and will consult with FHWA for a formal determination of 4(f) applicability, and whether or not the proposed use is de minimis (too minor for consideration).



The LPA must consider their project's potential to impact 4(f) resources and should coordinate with VDOT District Environmental Staff early in the project development process.

If 4(f) applies and the use is *de minimis*, then the LPA will provide all documentation necessary to the VDOT Project Coordinator, who will provide it to the District Environmental Manager (or designee) for coordination of the *de minimis* impact finding with FHWA.

If the use is not *de minimis*, then the LPA will consult with the District Environmental Manager (or designee) to determine whether a Programmatic or Individual Section 4(f) Evaluation must be prepared.



The identification of a *de minimis* determination requires an opportunity for public review and comment.

Nationwide Section 4(f) Programmatic Evaluations can be used for projects having only minor impacts on areas protected by Section 4(f), and take less time to process than an Individual Section 4(f) Evaluation. Prior to undertaking an Individual Section 4(f) Evaluation, the LPA should consult with the District Environmental Manager (or designee) to determine whether or not a Programmatic Evaluation can be used for the project.

FHWA and VDOT have agreed to use a <u>standardized form</u> for Nationwide Section 4(f) Programmatic Evaluations and <u>Individual Section 4(f) Evaluation</u>. Guidance for completing the Individual Section 4(f) evaluation can be found here.

### VDOT Responsibilities:

- The District Environmental Manager (or designee) can assist the
   LPA with the identification of 4(f) properties.
- The District Environmental Manager (or designee) will consult with FHWA regarding Section 4(f) applicability and as to whether or not the proposed use qualifies as de minimis. The District Environmental Manager (or designee) will notify the VDOT Project Coordinator, who will notify the LPA of FHWA's determinations.

- As applicable, the District Environmental Manager (or designee) will
  coordinate the de minimis impact finding with FHWA, and provide a
  written copy of it to the VDOT Project Coordinator, who will convey
  it to the LPA. The FHWA finding will be uploaded into CEDAR and
  any mitigation measures will be entered into the CEDAR
  Commitments tab.
- If the use is not de minimis, then the District Environmental
   Manager (or designee) will advise the LPA as to whether a
   Programmatic or Individual Section 4(f) Evaluation should be used for the project.
- As applicable, the District Environmental Manager (or designee) will
  provide comments on the LPA's draft Programmatic 4(f)
  Evaluation to the VDOT Project Coordinator LPA in 15 business
  days of receipt. The VDOT Project Coordinator will convey the
  comments to the LPA.
- After receiving the LPA's final Draft Programmatic 4(f) Evaluation, the District Environmental Manager (or designee) will submit it to FHWA for review, comment, and approval. If FHWA does not have any concerns, they will provide an electronic copy of a signed cover sheet to the District Environmental Manager (or designee) for conveyance to the LPA via the VDOT Project Coordinator. The VDOT Project Coordinator will convey this information to the LPA. The signed coversheet will be uploaded into CEDAR and any mitigation measures will be entered into the CEDAR Commitments tab.
- As applicable, the District Environmental Manager (or designee) will
  provide comments on the LPA's draft Individual Section 4(f)
  Evaluation to the VDOT Project Coordinator LPA in 15 business
  days of receipt. The VDOT Project Coordinator will convey the
  comments to the LPA.
- After receiving the LPA's final Draft Individual Section 4(f)
   Evaluation, the District Environmental Manager (or designee) will

submit it to FHWA for the Department of the Interior (DOI) and the official with jurisdiction's review, comment, and approval. Those comments will be addressed by the LPA and then resubmitted for FHWA approval of the Draft. If they do not have any concerns, they will provide an electronic copy of a signed cover sheet to the District Environmental Manager (or designee) for conveyance to the LPA via the VDOT Project Coordinator. The VDOT Project Coordinator will convey this information to the LPA. The signed coversheet will be uploaded into CEDAR and any mitigation measures will be entered into the CEDAR Commitments tab.

- After receiving the LPA's draft Final Individual Section 4(f) Evaluation, the District Environmental Manager (or designee) will submit it to FHWA for Legal Sufficiency review. Those comments will be addressed by the LPA and then resubmitted for FHWA approval of the Final. If they do not have any concerns, they will provide an electronic copy of a signed cover sheet to the District Environmental Manager (or designee) for conveyance to the LPA via the VDOT Project Coordinator. The VDOT Project Coordinator will convey this information to the LPA. The signed coversheet will be uploaded into CEDAR and any mitigation measures will be entered into the CEDAR Commitments tab.
- The District Environmental Manager (or designee) will upload all relevant documentation, especially FHWA's signed cover sheet, and project materials into CEDAR.
- VDOT will conduct random reviews to confirm LPA implementation process for all environmental commitments.

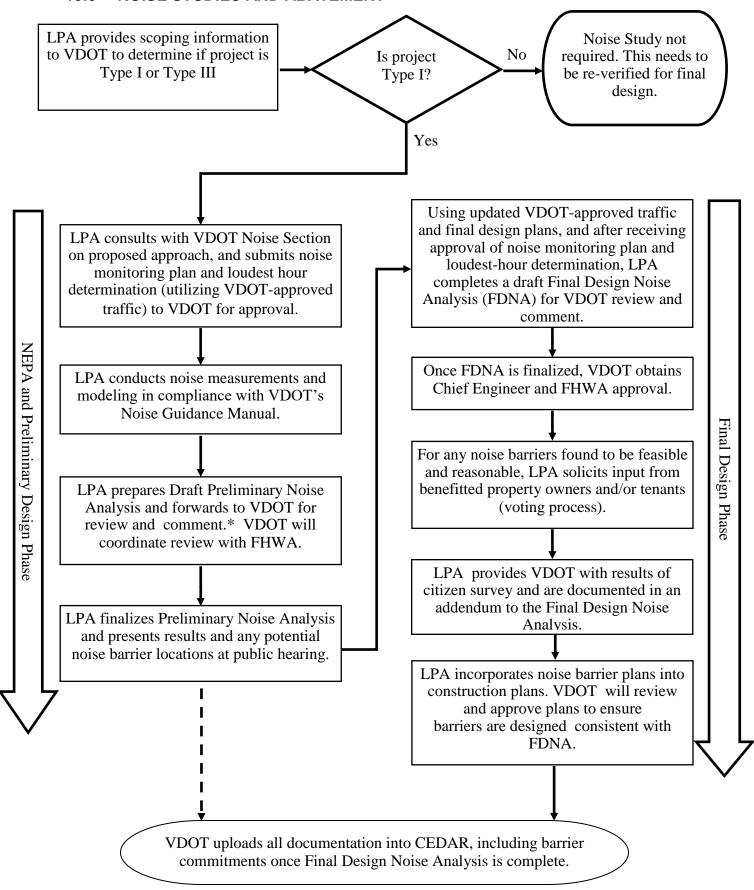
### 15.5.4 References

- FHWA Section 4(f) Program Overview
- FHWA Section 4(f) Policy Paper
- Section 4(f) Independent Bikeway or Walkway Construction Projects
- Section 4(f) Use of Historic Bridges
- Section 4(f) Involvements Minor with Historic Sites
- <u>Section 4(f) Involvements with Minor Public Parks, Recreation Lands, and Wildlife and Waterfowl Refuges</u>
- Section 4(f) Evaluation and Approval for Transportation Projects That Have a Net Benefit to a Section 4(f) Property
- Section 4(f) Tutorial
- Section 4(f) Evaluation form

# 15.6 - NOISE STUDIES AND ABATEMENT

| 15.6.1 | <u>Introduction</u>                  |
|--------|--------------------------------------|
| 15.6.2 | <u>Applicability</u>                 |
| 15.6.3 | Noise Abatement Coordination Process |
|        | 15.6.3.1 Project Type Determination  |
|        | 15.6.3.2 Noise Analysis              |
|        | 15.6.3.3 Noise Abatement Design      |
|        | 15.6.3.4 Citizen Coordination        |
| 15.6.4 | References                           |

#### 15.6 NOISE STUDIES AND ABATEMENT



#### 15.6.1 Introduction

Federal regulations (<u>23 CFR Part 772</u>) require that each State Transportation Agency determine and analyze anticipated noise impacts and alternative noise abatement measures for those impacts for specific type of highway construction projects.

In response to new technology and the industry practices, FHWA proposed changes to federal noise abatement policy and regulation in a final rule that was published on July 13, 2010 with an effective date of July 13, 2011. It required each State DOT to revise its noise policy to be in accordance with this final rule. FHWA approved the <a href="VDOT Traffic Noise Impact Analysis Guidance Manual">VDOT Traffic</a> Noise Impact Analysis Guidance Manual on March 15, 2011. The CTB approved the Manual on June 15, 2011. The Manual became effective on July 13, 2011, and was last updated on February 20, 2018.

The new policy addresses general applicability (FHWA resources, General Assembly mandate, and administration of the policy) and creates a companion document that covers details in a comprehensive manner. The companion document is titled "Highway Traffic Noise Impact Analysis Guidance Manual". The VDOT noise policy, guidance manual, and other resources are located at: <a href="http://www.virginiadot.org/projects/pr-noise-walls-about.asp">http://www.virginiadot.org/projects/pr-noise-walls-about.asp</a>

A noise barrier wall is a specially designed structure built to reduce noise levels created by nearby highway traffic. It is built only after noise impact studies are conducted and certain conditions are met. VDOT conducts studies and looks into options for reducing noise levels along proposed federally funded highway improvement projects. In order to be considered for noise abatement, projects must meet one of the following conditions:

- (1) The construction of a highway on new location; or,
- (2) The physical alteration of an existing highway where there is either:
  - (i) Substantial Horizontal Alteration. A project that halves the distance between the traffic noise source and the closest receptor between the existing condition to the future build condition; or,

- (ii) Substantial Vertical Alteration. A project that removes shielding therefore exposing the line-of-sight between the receptor and the traffic noise source. This is done by either altering the vertical alignment of the highway or by altering the topography between the highway traffic noise source and the receptor; or,
- (3) The addition of a through-traffic lane(s). This includes the addition of a through-traffic lane that functions as a HOV lane, High-Occupancy Toll (HOT) lane, bus lane, or truck climbing lane; or,
- (4) The addition of an auxiliary lane, except for when the auxiliary lane is a turn lane; or,
- (5) The addition or relocation of interchange lanes or ramps added to a quadrant to complete an existing partial interchange; or,
- (6) Restriping existing pavement for the purpose of adding a through-traffic lane or an auxiliary lane; or,
- (7) The addition of a new or substantial alteration of a weigh station, rest stop, ride-share lot or toll plaza.

# 15.6.2 Applicability

The requirements outlined in this section apply to all federal-aid projects and projects developed to qualify for federal-aid that meet one of the conditions outlined above.

#### 15.6.3 Noise Abatement Coordination Process

# 15.6.3.1 Project Type Determination

Type I projects generally involve the construction of a highway on new location or the physical alteration of an existing highway which significantly changes the horizontal or vertical alignment or increases the number of through traffic lanes and are further defined in section 15.6.1 (1) through (7). Only those projects determined to be Type I

<u>federal-aid projects</u> require noise analysis. <u>Type III projects</u> do not need to be evaluated for noise abatement. The project type determination (i.e., Type I or Type III) shall be reviewed and approved by the VDOT Noise Section.

## 15.6.3.2 Noise Analysis

Although the LPA is responsible for conducting the preliminary and/or final design noise analysis, they must consult with the VDOT Noise Section to ensure that the approach and methodologies being used in the analysis meet FHWA and VDOT requirements. Moreover, the LPA is required to address all comments provided by the VDOT Noise Section and incorporate suggested changes into the analysis. The LPA may request a coordination meeting with VDOT Noise staff to discuss and plan the analysis.

The LPA will provide the draft and final Preliminary Design Noise Analysis

Technical Report, as well as the Final Design Noise Analysis Technical Report, to
the VDOT Project Coordinator for transmission to the VDOT Noise Section for review.

The noise analysis must document the existing, no-build (where applicable), and the
design year noise environment, and the results must be included in the NEPA
documentation, as appropriate. This information should also be used to ensure that the
appropriate Right- of-Way and design considerations occur.

The VDOT Noise Section and FHWA will review and provide comments on any draft Noise Technical Reports within 30 days of receipt from the LPA or their consultant.

### 15.6.3.3 Noise Abatement Design

The LPA will ensure design and construction of noise abatement (barriers, berms, etc.) as per the approved Final Design Noise Analysis. The LPA will provide the VDOT Noise Section with any changes to design plans that occur after the Final Design Noise Analysis has been approved, and will evaluate any associated noise level changes.

Noise Abatement Specialists use computer models to analyze and predict noise levels based on the loudest hour of the day for future conditions. Along with the roadway design, they must consider the area's topography, the distance between the road and nearby properties, traffic speeds and the sounds created by different types of vehicles. The computer model uses that data to predict the future noise level, which is compared with the FHWA and VDOT noise abatement criteria. If this comparison identifies an impact, noise reduction options must be evaluated.

Several options including noise barriers are available to mitigate highway traffic noise, as outlined in the VDOT Highway Traffic Noise Impact Analysis Guidance Manual.

Noise barriers can reduce traffic noise significantly and improve quality of life for people living behind them. However, noise barriers must meet the following conditions to be considered feasible and/or reasonable for construction:

To be feasible a noise barrier:

- (1) Must reduce noise levels by at least 5 decibels at 50 percent (50%) or more of the impacted receptors; and;
- (2) Must be possible to design and construct the noise abatement measure in the proposed location. The factors related to the design and construction include: safety, barrier height, topography, drainage, utilities, and maintenance of the abatement measure, maintenance access to adjacent properties, and general access to adjacent properties (i.e. arterial widening projects)

All of the reasonableness factors listed below must collectively be achieved in order for a noise abatement measure to be deemed reasonable:

(1) The viewpoints of the benefitted citizens shall be obtained through surveys. Fifty percent (50%) or more of the respondents shall be required to favor the noise abatement measure in determining reasonableness, and

- (2) The noise barrier must be 1,600 square feet or less per benefited receptor to be considered cost-effective, and
- (3) The noise barrier shall reduce noise levels by 7 decibels for at least one noiseimpacted property.

#### 15.6.3.4 Citizen Coordination

After the approval of the Final Design Noise Analysis by the VDOT Noise Section, and the concurrence from the VDOT's Chief Engineer and FHWA, the LPA will send out certified survey letters to affected property owners as outlined in VDOT's *Highway Traffic Noise Impact Analysis Guidance Manual*. The citizen barrier voting package shall be reviewed and approved by the VDOT Noise Section prior to mailing. A graphic showing location of the proposed noise barrier wall is also required as part of the mailing.

The affected citizens have the final say in the construction of barriers. If fifty percent or more of the benefited properties are in favor of the noise barrier, the barrier is included as part of the construction plans. A property is said to be benefitted if it receives 5 decibels or more of noise reduction from an evaluated noise barrier.

The LPA will provide the results of the citizen survey to the VDOT Noise Section. All votes received shall be documented in an addendum to the final design noise analysis.

### VDOT Responsibilities:

- The District Environmental Manager (or designee) will coordinate with the VDOT Noise Section to determine whether the project is Type I or Type III, and whether or not a noise analysis will need to be completed.
- The District Environmental Manager (or designee) will provide the VDOT Project Coordinator the VDOT Noise Section's determination within 7 business days of the request. The VDOT Project Coordinator will convey this information to the LPA.

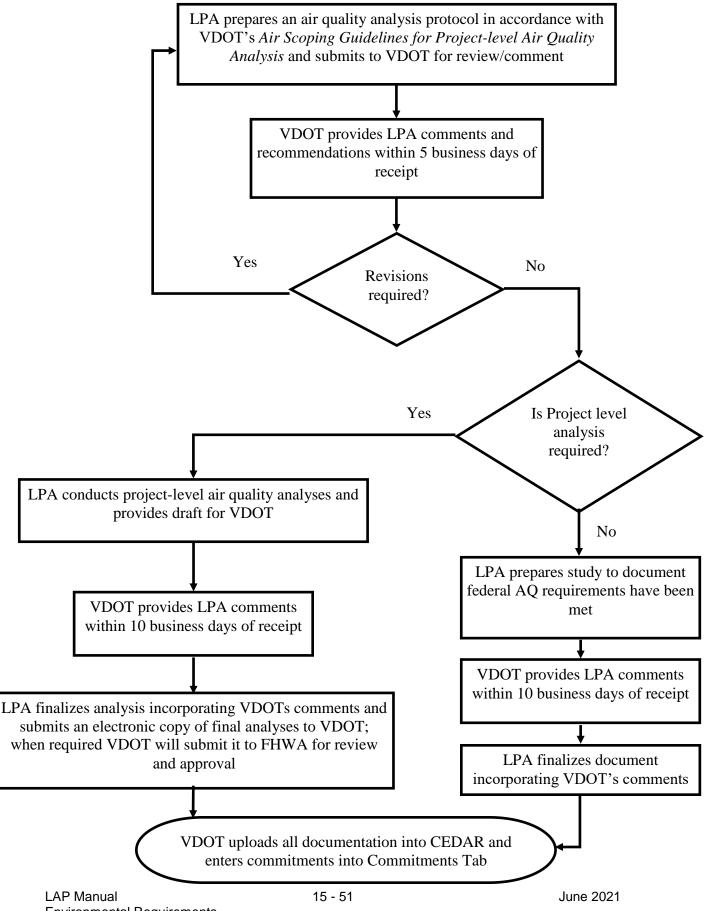
- The District Environmental Manager (or designee) will coordinate with the VDOT Noise Section on the review and approval of any needed preliminary noise analysis and/or final design noise analysis.
- The VDOT Project Coordinator will facilitate the LPA's coordination of any design changes made to the plans after the completion of the Final Noise Abatement Report with the VDOT Noise Section.
- The VDOT Noise Section will obtain the Chief Engineer/FHWA
  concurrence memorandum for noise barriers recommended for
  construction and provide it to the VDOT Project Coordinator via the
  District Environmental Manager (or designee). The VDOT Project
  Coordinator will convey it to the LPA.
- The VDOT District Environmental Manager (or designee) will upload all relevant documentation and project materials into CEDAR. The approved noise barriers for construction will be entered into the Commitments tab in CEDAR by the VDOT Noise Section.
- VDOT will conduct random reviews to confirm LPA implementation process for all environmental commitments.

#### 15.6.4 References

- VDOT "About Noise Walls"
- State Noise Abatement Policy
- FHWA's Highway Traffic Noise Analysis and Abatement Policy and Guidance
- Bridge Manuals Soundwall; Volume V-Part 12

# **15.7 - AIR QUALITY**

- 15.7.1 Introduction
- 15.7.2 Applicability
- 15.7.3 Air Quality Coordination Process
- 15.7.4 References



**Environmental Requirements** 

#### 15.7.1 Introduction

The Clean Air Act requires that transportation projects not result in, or contribute to, a violation of the National Ambient Air Quality Standards (NAAQS), or delay timely attainment of them. As such, all federally-funded transportation plans, improvement programs, and projects must be shown to conform to the purpose of the Air Quality State Implementation Plan (SIP) in all non-attainment and maintenance areas¹ throughout Virginia. This process is called Transportation Conformity and applies to regional long-range transportation plans (LRTP) and transportation improvement programs (TIP), as well as individual transportation projects.

In areas where transportation conformity applies, regionally significant transportation projects must be included in a conforming LRTP and/or TIP. Regional transportation conformity requirements are generally met by performing a regional emissions analysis<sup>2</sup> for various analysis years throughout the timeframe of the LRTP, and the total projected air pollutant emissions must be demonstrated to fall below the motor vehicle emissions budgets included in the applicable Air Quality Plan. This function is typically performed by VDOT, or in the case of Northern Virginia, by the National Capital Region Transportation Planning Board.

In addition, NEPA requires each federally-funded transportation project be evaluated for its potential impact on air quality in the immediate vicinity of the project. Each applicable project must demonstrate that sensitive populations will not be exposed to pollutant concentrations above an applicable air quality standard. Depending upon its location and document type, projects may need to be evaluated for its impact on carbon monoxide (CO), mobile source air toxics (MSAT), and greenhouse gases (GHG).

Richmond/Tri-Cities, and Hampton Roads.

LAP Manual Environmental Requirements

<sup>&</sup>lt;sup>1</sup> Per a 2/16/2018 court decision (South Coast Air Quality Management District v. EPA, or "South Coast II"), all areas in the country that were in nonattainment or maintenance for the 1997 eight-hour ozone NAAQS were again made subject to conformity for that standard, notwithstanding its revocation by EPA in 2015. This decision in part affects "orphan areas" (as defined in the ruling), which in Virginia includes Fredericksburg,

<sup>&</sup>lt;sup>2</sup> Per <u>EPA guidance</u> dated November 2018, orphan areas affected by South Coast II can demonstrate conformity without performing a regional emissions analysis.

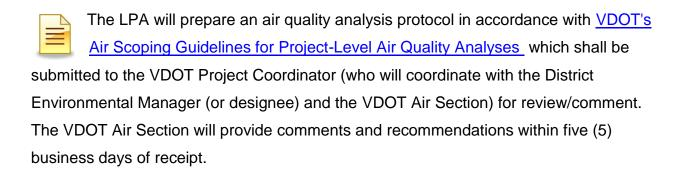
VDOT's <u>Scoping Guidelines for Project-Level Air Quality Analyses</u>, <u>Project-Level Air Quality Resource Document</u>, and <u>Template Report for Project-Level Air Quality Analyses</u> set standards for air quality assessment work and must be followed to avoid approval delays.

## 15.7.2 Applicability

- All federal-aid projects and projects developed to qualify for federal-aid.
- Regionally significant non-federal aid projects, as identified in VDOT's SYIP.
- Transportation conformity requirements apply only to transportation projects located in Virginia's air quality nonattainment and maintenance areas. Currently, this only includes the Northern Virginia region<sup>3</sup>.

# 15.7.3 Air Quality Coordination Process

The LPA will review the requirements outlined in VDOT's <u>Project-Level Air Quality Analysis Resource Document</u> and in consultation with VDOT Air Quality staff to determine which, if any, project-level air studies (i.e., CO, MSAT, and/or GHG) are required, as well as the appropriate level of analysis (i.e., qualitative or quantitative).



The LPA will perform the required project-level air quality analyses and submit an electronic draft to the VDOT Project Coordinator for submission to VDOT's Air Section

-

<sup>&</sup>lt;sup>3</sup> See footnotes 1 and 2, as conformity requirements pertaining to the 1997 eight-hour ozone standard were recently reinstated in the Richmond/Tri-Cities, Hampton Roads, and Fredericksburg regions.

via the District Environmental Manager (or designee). The VDOT Air Section will provide comments within 10 business days of receipt. After consideration of VDOT's comments, the LPA will submit an electronic copy of the final analyses to the VDOT Project Coordinator for submission to VDOT's Air Section via the District Environmental Manager (or designee). When appropriate, VDOT Air Quality Staff will submit the final analysis to FHWA for review and approval.

### VDOT Responsibilities:

- The VDOT Project Coordinator and the District Environmental
   Manager (or designee) will work with the VDOT Air Section to provide
   technical advice to the LPA, as requested during development of the
   Air Quality analyses.
- The VDOT Air Section will review and provide comments for protocols within five (5) business days of receipt. Comments for draft analyses will generally be provided within 10 business days of receipt.
- The VDOT Air Section will submit draft/final project-level air studies to FHWA as appropriate.
- The District Environmental Manager (or designee) will upload all relevant documentation and project materials into CEDAR.

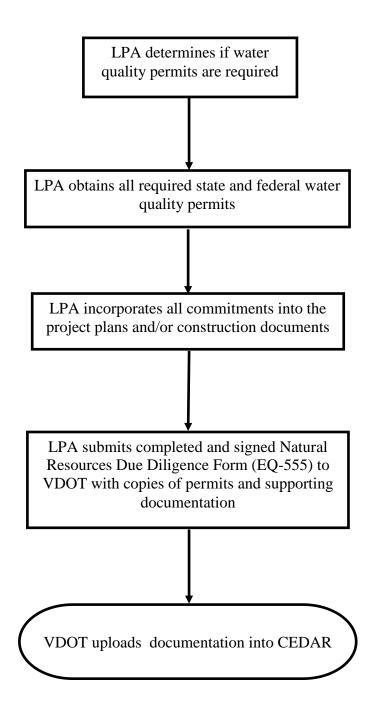
#### 15.7.4 References

- Air Scoping Guidelines for Project-Level Air Quality Analyses
- VDOT's Project-Level Air Quality Analysis Resource Document
- Template Report for Project-Level Air Quality Analyses
- 2016 FHWA-VDOT Programmatic Agreement for Project Level Air Quality Studies for Carbon Monoxide
- FHWA Air Quality
- FHWA Air Toxics

# **15.8 - WATER QUALITY PERMITS**

- 15.8.1 Introduction
- 15.8.2 Applicability
- 15.8.3 Water Quality Permitting Coordination Process
- 15.8.4 References

### 15.8 WATER QUALITY PERMITTING



#### 15.8.1 Introduction

There are varieties of different state and federal regulations that are applicable when a transportation project impacts streams, wetlands, or other Waters of the United States (WOUS). LPAs should expect to consult with the US Army Corps of Engineers (USACE) for permits for fill and/or excavation to WOUS, including wetlands. Additionally, LPAs may be required to consult with the Virginia Department of Environmental Quality (VDEQ) and/or the Virginia Marine Resources Commission (VMRC) for permits based on the scope of the project and potential impacts to WOUS. LPAs bordering the Tennessee River or any of its tributaries may be required to also obtain permits through the Tennessee Valley Authority (TVA). Project permitting can be challenging as well as time consuming, and consultant assistance is highly recommended if qualified in-house staff is not available to assist with this undertaking.

# 15.8.2 Applicability

The requirements outlined in this section are applicable to all transportation projects.

# 15.8.3 Water Quality Permitting Coordination Process

The locality must design its projects in accordance with all applicable laws and regulations, and is responsible for obtaining all necessary regulatory approvals, permits, and licenses for each project, which may include United States Coast Guard (USCG) permits over navigable waterways and USACE permits for impacts to WOUS (streams and wetlands), as well as any other permits issued by state agencies. LPA's should also demonstrate reasonable efforts to avoid/minimize impacts to surface waters as part of the design process. Unless otherwise agreed to, VDOT will not be involved in the LPA's efforts to obtain the regulatory approvals, permits, or licenses.

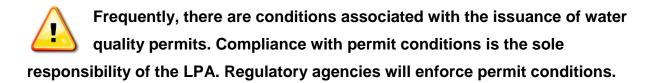
Documentation of anticipated water quality permits is required prior to the completion of the NEPA document. The LPA should submit this documentation to the VDOT Project Coordinator, and the VDOT Project Coordinator send the documentation to the Environmental Manager (or designee). Permit acquisition (Activity 70) is tracked on the

VDOT external dashboard for project development. If reporting permits (i.e. permits that require completion of a Joint Permit Application and/or submittal to VMRC) are required by federal and/or state permitting agencies, Activity 70 actual start and actual end dates must be provided to the VDOT project coordinator from the LAP for entry into CEDAR to inform the external VDOT dashboard. If a reporting permit is not required, the LPA must notify the LAP coordinator so the task can be zeroed out to inform the external VDOT dashboard.

Prior to federal authorization for construction advertisement, the LPA must submit a completed and signed Natural Resources Due Diligence

Certification Checklist (EQ-555) with supporting documentation such as permit authorizations, agency correspondence, environmental commitments, etc. This documentation must be submitted as part of the PS&E Submittal Package (see chapter 12.6). VDOT cannot complete the PS&E Re-Evaluation (EQ-200) or the Environmental Certification (EQ-103) without this information.

The LPA is required to maintain project files demonstrating that all project commitments (not just NEPA commitments) have been implemented and completed prior to project completion. VDOT will conduct random reviews to confirm an implementation process is in place and being followed.



### **VDOT** Responsibilities:

- The VDOT District Environmental Manager (or designee) receives the LPA's documentation of anticipated water quality permits from the VDOT Project Coordinator prior to completing the NEPA document.
- The VDOT District Environmental Manager (or designee) receives the LPA's completed and signed Natural Resources Due Diligence Certification Checklist (EQ-555), and copies of documentation from

- regulatory agencies (e.g. clearance correspondence or permits obtained) supporting it, from the VDOT Project Coordinator.
- The VDOT District Environmental Manager (or designee) will upload all relevant documentation and project materials into CEDAR,
- VDOT will conduct random reviews to confirm LPA implementation process for all environmental commitments.

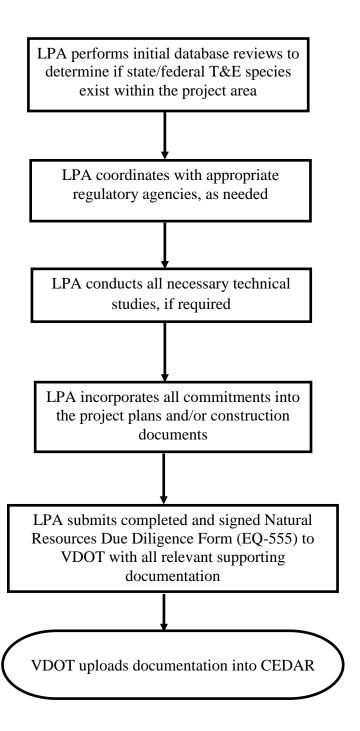
#### 15.8.4 References

- <u>Virginia Department of Environmental Quality Water Division</u>
- US Army Corps of Engineers Norfolk District
- <u>Virginia Marine Resource Commission</u>
- Natural Resources Due Diligence Certification Checklist (EQ-555)
- Tennessee Valley Authority

# 15.9 - THREATENED AND ENDANGERED SPECIES

- 15.9.1 Introduction
- 15.9.2 Applicability
- 15.9.3 T&E Coordination
- 15.9.4 References

### 15.9 THREATENED AND ENDANGERED SPECIES



#### 15.9.1 Introduction

LPAs are required to meet all state and federal requirements pertaining to Threatened and Endangered (T&E) species, and to address the potential effects and impacts of their projects on both state and federal-listed T&E species in consultation with the appropriate regulatory agencies. LPAs may expect to coordinate with the US Fish and Wildlife Service (USFWS), the Virginia Department of Game and Inland Fisheries (DGIF), the Division of Natural Heritage (DNH) within the Virginia Department of Conservation and Recreation (DCR), as well as the VDOT District Environmental Section.

## 15.9.2 Applicability

The requirements outlined in this section are applicable to federal-aid projects, projects developed as federally eligible and projects requiring federal permits.

#### 15.9.3 T&E Coordination

The LPA will perform data base reviews to determine if listed state/federal T&E species exist within the project area. The review will include data available from DCR-DNH, DGIF as well as the USFWS Information, Planning and Conservation System (IPaC). The LPA should also review the Center for Conservation Biology Eagle Nest Locator, the DGIF ArcGIS Northern-long eared bat Winter Habitat and Roost Trees Application, and the DGIF ArcGIS Little Brown Bat and Tri-colored Bat Winter Habitat and Roosts Application for more specific location information pertaining to these species. Based on this initial review, LPAs would then coordinate with the appropriate regulatory agencies, and conduct any technical studies (i.e. habitat assessment, species surveys, Biological Evaluations or Biological Assessments) as required.

Please be aware that most species requiring surveys have defined times of the year, also referred to as survey windows, when work must be conducted. Frequently, these survey windows represent a relatively short period of time to perform the work. Failure

to schedule species surveys in a timely fashion may result in missing the survey window and having to wait until the next survey window (typically the following year) to perform the work, potentially resulting in significant project delays.

The LPA will provide the VDOT Project Coordinator with the results of their coordination, as well as any studies, in conjunction with a completed and signed Natural Resources Due Diligence Certification Checklist (EQ-555) for conveyance to the District Environmental Manager (or designee). A current USFWS IPaC review (completed within the last six months) including the Official Species List is required prior to the completion of the NEPA document. The LPA should submit documentation of the review to the VDOT Project Coordinator, and the VDOT Project Coordinator sends the documentation to the District Environmental Manager (or designee). The completed and signed EQ-555 with documentation of current T&E reviews is required prior to construction authorization so that the District Environmental Manager can complete the PS&E Re-evaluation (EQ-200) and Environmental Certification (EQ-103).

T&E documentation must have been updated within the last 6 months or updated at the last project milestone, whichever time period is shorter, in order for VDOT certification. Frequently the T&E coordination will need to be updated/confirmed by the LPA prior to submission of the completed EQ-555.

In order to comply with state and federal requirements, the LPA must incorporate all environmental commitments agreed to with the regulatory agencies during the T&E coordination process into their project plans and/or construction documents (e.g. avoidance of specified area, relocation of species prior to ground disturbance, Time-of-Year Restrictions, etc.). The LPA is required to maintain project files demonstrating that all project commitments (not just NEPA commitments) have been implemented and completed prior to project completion. VDOT will conduct random reviews to confirm an implementation process is in place and being followed.

## VDOT Responsibilities:

- The VDOT District Environmental Manager (or designee) receives the LPA's IPaC review documentation from the VDOT Project Coordinator prior to completing the NEPA document
- The VDOT District Environmental Manager (or designee) receives the LPA's completed and signed Natural Resources Due Diligence Certification Checklist (EQ-555), and copies of documentation from regulatory agencies (e.g. clearance correspondence or permits obtained) supporting it, from the VDOT Project Coordinator.
- The District Environmental Manager (or designee) will upload all relevant documentation and project materials into CEDAR.
- VDOT will conduct random reviews to confirm LPA implementation process for all environmental commitments.

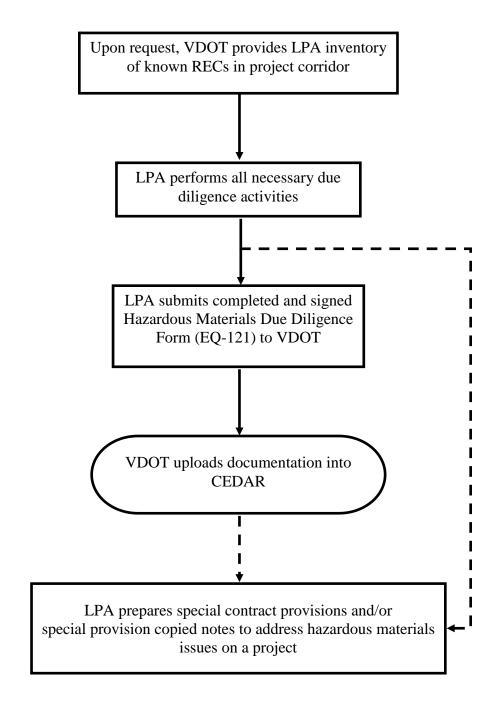
#### 15.9.4 References

- US Fish & Wildlife Service Endangered Species Act
- Virginia Department of Conservation & Recreation's Division of Natural Heritage
- Virginia Department of Game & Inland Fisheries
- Natural Resources Due Diligence Certification Checklist

# **15.10 - HAZARDOUS MATERIALS**

- 15.10.1 Introduction
- 15.10.2 Applicability
- 15.10.3 Hazardous Materials Coordination Process
- 15.10.4 References

## 15.10 HAZARDOUS MATERIALS



#### 15.10.1 Introduction

LPAs are responsible for performing an appropriate level of environmental "due diligence" to determine any "recognized environmental conditions" (RECs) on properties that will be acquired for the project. Additionally, LPAs will need to determine any such conditions on existing right-of-way that might impact construction activities. Such RECs can indicate a continuing release, past release, or a material threat of a release of hazardous substances or petroleum into the soil, groundwater or surface water of the property or adjacent properties, or the presence of such impairments associated with buildings or structures.

All due diligence investigations must satisfy the practices that constitute All Appropriate Inquiries into the previous ownership and uses of the property compliant with 40 CFR Part 312 and consistent with good commercial or customary practice as defined in 42 U.S.C. 9601(35) (B). As referenced in 40 CFR Part 312, accepted industry environmental due diligence procedures are available through <u>ASTM-International</u>. When RECs are determined to be present, the LPA is responsible for coordinating with appropriate environmental agencies to determine what, if any, regulatory requirements must be met prior to, during, and/or following construction. The LPA should be mindful that regulations and industry standards discuss the timeframes when all appropriate inquiry studies must be updated to qualify for liability relief.

The LPA should take prudent steps to avoid, minimize, contain or otherwise manage potential impacts from contamination or potential sources of contamination through alignment shifts or design changes. Where such impacts cannot feasibly be avoided, the LPA is responsible for developing cost estimates for site closure/remediation/mitigation and addressing the impacts either prior to project construction (e.g. underground storage tank closure) or during the construction phase through the use of specific contract provisions.

The responsible entity must also ensure that appropriate inspections are made for asbestos containing materials and that provisions are made to remove/abate or

otherwise mitigate such hazards. VDOT has a number of established procedures for asbestos inspection, asbestos abatement, and asbestos project monitoring and the LPA is encouraged to coordinate with the District Environmental Manager (or designee) to obtain these procedures.

## 15.10.2 Applicability

- Federal-aid projects and projects developed to qualify for federal aid.
- All projects where VDOT will own the right-of-way and/or maintain the project after construction.

## **15.10.3 Hazardous Materials Coordination Process**

Upon request from the LPA, the District Environmental Manager (or designee) will provide the LPA any information VDOT has on file associated with previously identified RECs within the project corridor. The LPA should use this information in addition to field review and any prudent further due diligence activities they deem appropriate.

After completion of the due diligence activities, the LPA must submit a completed and signed <a href="Hazardous Materials Due Diligence form">Hazardous Materials Due Diligence form</a> (EQ-121) to the VDOT Project Coordinator for conveyance to the District Environmental Manager and the VDOT Regional Right-of-Way Manager for Right-of-Way Certification prior to Right-of-Way Acquisition.

At times, hazardous materials mitigation must be performed during construction. On these occasions, the LPA shall prepare contract provisions to address hazardous materials issues on a project (e.g. petroleum contamination, lead paint, asbestos inspections, abatement, and monitoring). VDOT has a number of special provisions templates and examples. Upon request from the LPA, the District Environmental Manager (or designee) will provide copies of these provisions. An additional resource is the VDOT-produced video "Hazardous Materials Issues with Locally Administered Transportation Projects" on YouTube.

It is the LPA's responsibility to ensure that solid waste, hazardous waste, and hazardous materials are managed in accordance with all applicable environmental regulations; and that good housekeeping, waste minimization, and pollution prevention practices are implemented for the project.

## VDOT Responsibilities:

- The VDOT Project Coordinator receives the completed and signed EQ-121 form from the LPA and conveys it to both the VDOT District Environmental and Right-of-Way Managers, in support of the, Right-of-Way acquisition, and PS&E re-evaluation / Environmental Certification processes.
- The District Environmental Manager (or designee) will upload all relevant documentation and project materials into CEDAR.

#### 15.10.4 References

- **ASTM-International**
- Virginia Department of Environmental Quality Waste
- Hazardous Materials Due Diligence form (EQ-121)
- **VDOT Asbestos Specifications**

# 15.11 - ENVIRONMENTAL RE-EVALUATIONS & CERTIFICATION

- 15.11.1 Introduction
- 15.11.2 Applicability
- 15.11.3 Right of Way Re-evaluation
- 15.11.4 PS&E Re-evaluation & Environmental Certification

#### 15.11 RE-EVALUATIONS AND CERTIFICATION

#### 15.11.1 Introduction

The VDOT District Environmental Manager must certify that the environmental documentation is complete and valid prior to federal Right-of-Way and construction authorizations.

## 15.11.2 Applicability

All federal-aid projects and projects developed to qualify for federal-aid.

## 15.11.3 Right of Way Re-evaluation

Prior to Right-of-Way (R/W) authorization (when the acquisition involves federal Right-of-Way funds), VDOT must confirm that the Right-of-Way proposed for purchase conforms to the footprint studied in the NEPA document. This is documented by VDOT in the Re-evaluation for R/W Authorization form (EQ-201) and provided to FHWA.

Projects for which a Programmatic Categorical Exclusion (PCE) has been prepared are not subject to a formal Right-of-Way Re-evaluation using the EQ-201 form; however, FHWA regulation still requires a re-evaluation prior to a major federal approval. Therefore, LPAs should contact the District Environmental Section prior to seeking Right-of-Way Authorization to ensure that the NEPA approval is still valid.

## **VDOT** Responsibilities:

The VDOT Project Coordinator provides the PM-130 form and R/W
plans to the District Environmental Manager (or designee) to trigger
the review for Right-of-Way authorization.

- The District Environmental Manager reviews the R/W plans and environmental documentation submitted by the LPA, and completes the EQ-201 within 15 business days of receipt.
- The District Environmental Manager (or designee) will save the completed EQ-201 to the CEDAR Documentation tab and send a copy to the VDOT Project Coordinator for conveyance to the LPA.

# 15.11.4 Plans, Specifications, &Estimates (PS&E) Re-evaluation & Environmental Certification/Commitments Checklist

Prior to Construction authorization by FHWA, the District Environmental Manager will conduct a Re-Evaluation for PS&E Authorization using the EQ200 form to confirm that the plans proposed for construction match the footprint originally studied in the NEPA document, as well as an Environmental Certification/Commitments Checklist form (EQ-103) that all required environmental permits, environmental commitments and conditions have been fulfilled, or plans are in place to fulfill them.

The environmental documentation and project plans that the LPA provides to the VDOT Project Coordinator are forwarded to the District Environmental Manager who will review them and complete the EQ-200 and the EQ-103. Together, these communicate to both VDOT and FHWA that the environmental documentation prepared by the LPA is sufficient to advance their project to construction.

Prior to requesting authorization to advertise the project, the LPA Project Manager should review the requirements identified in these forms and ensure that all of the necessary documentation is complete and has been submitted to the VDOT Project Coordinator. Incomplete or missing documentation will delay VDOT's ability to conduct the necessary re-evaluations required to request FHWA authorization for project advertisement.

## **VDOT** Responsibilities:

- VDOT Project Coordinator provides the PM-130 form and final plans to the District Environmental Manager (or designee) to trigger the review for PS&E authorization.
- The District Environmental Manager reviews the plans and environmental documentation submitted by the LPA, including the signed EQ-121 and signed EQ-555, and completes the EQ-200 and EQ-103 forms within 15 business days of receipt.

The District Environmental Manager (or designee) will save the completed EQ-200 and EQ-103 to the CEDAR Documentation tab and will send copies to the VDOT Project Coordinator for conveyance to the LPA.

# 15.12 - ENVIRONMENTAL COMPLIANCE DURING CONSTRUCTION

15.12.1 Introduction

## 15.12 Environmental Compliance

#### 15.12.1 Introduction

Coordination with state and federal regulatory agencies and completion of NEPA documents may result in environmental commitments that must be implemented during design, construction, or post-construction. It is the responsibility of the LPA to ensure environmental process steps or environmental commitments made to regulatory agencies are implemented both in design and construction. It is the LPA's responsibility to notify VDOT of any commitments in writing for incorporation into the administrative record and tracked accordingly.

The LPA is required to maintain project files demonstrating that all project commitments (not just NEPA commitments) have been implemented and completed prior to project completion. VDOT will conduct random reviews to confirm an implementation process is in place and being followed. Failure to implement environmental commitments can result in the LPA's loss of federal aid or the possibility of fines and criminal convictions.

LPAs are responsible for the compliance with all environmental laws and regulations applicable to their projects.

## Chapter 15 - Environmental - Checklist

| CH 15 - Environmental      |
|----------------------------|
| CH 13 - Lilviloilillelitai |

Localities and VDOT are responsible for ensuring that the environment is protected from potential adverse impacts due to transportation projects. As defined, the environment includes both natural and cultural resources. LPAs must comply with NEPA when using federal funds or when the project is federal eligible. LPAs must comply with SERP when using state funds and the total project cost is \$500,000 or more (PE, RW, CN). This checklist outlines the elements and processes that must be addressed to ensure compliance on a broader scale with NEPA for federally funded projects and on a narrower scale with SERP for State funded projects.

| SUBMIT | COMPL | F    | S-V  | S-L  | TA | UCI | Requirement  | Reference               |                                  |
|--------|-------|------|------|------|----|-----|--|-------------------------|----------------------------------|
|        |       |      |      |      |    |     |  | LAP                     | Other**                          |
|        |       | Х    | Х    | Х    | Х  | Х   | X Submit EQ-429 Project Early<br>Notification Form & project<br>location map   |                         |                                  |
|        |       | X*** | X*** | X*** | Х  | Х   | Hold Scoping/kickoff meeting or discussion   | <u>15.1.1</u>           |                                  |
|        |       | X    | Χ    | Χ    | Х  | X   | Obtain Environmental<br>Scoping Recommendations<br>from VDOT   | <u>15.1.1</u>           |                                  |
|        |       |      | Х    | Х    | Х  | Х   | Comply with SERP for State-<br>funded projects valued at<br>\$500,000 or more.   | <u>15.3</u>             |                                  |
|        |       | Х    |      |      | Х  | X   | Consult with District Environmental Section regarding level of NEPA document and prepare and submit NEPA Concurrence form for CEs and EAs  | 15.2.1<br>and<br>15.2.3 | 42USC4332<br>40CFR1500-<br>1508  |
|        |       | Х    |      |      | Х  | Х   | Prepare and submit NEPA document and supporting documentation for PCE/CE   | <u>15.2.4</u>           | 42USC4332<br>40CFR1500-<br>1508  |
|        |       | Х    | 1    | 1    | Х  | Х   | Complete NEPA EA (if required) prior to Public Hearing and any R/W acquisition   | <u>15.2.5</u>           | 42USC4332<br>40CFR1500-<br>1508  |
|        |       | Х    |      | 1    | X  | X   | Coordinate Section 106 process with VDHR, including eligibility and effect; submit technical reports and VDHR correspondence to VDOT. Consult with VDOT if a project has an adverse effect and an MOA is required. | <u>15.4</u>             | 16USC470f                        |
|        |       | Х    | -1   | -1   | Х  | Х   | Coordinate with VDOT regarding the use of 4(f) resources, and complete <i>de minimis</i> coordination, and   | <u>15.5</u>             | 23CFR774<br>49USC303<br>23USC138 |

|            | Ī | Ī    |   |   | Section 4f Evaluation, if   | ]                |                     |
|------------|---|------|---|---|---|------------------|---------------------|
|            |   |      |   |   | applicable  |                  |                     |
|            | X | <br> | Х | X | Coordinate methodologies, analyses, and findings with VDOT's Noise Section when applicable  | <u>15.6</u>      | 42USC4332(<br>2)    |
|            | Х | <br> | Х | X | Coordinate the development of Air Quality Analyses with VDOT's Air Section  | <u>15.7</u>      | 42USC1857           |
|            | X | <br> | X | X | Prior to NEPA completion, provide to VDOT documentation of anticipated water quality permits and the current IPaC review (including the Official Species List) completed for T&E  | 15.8 and<br>15.9 | 42USC4321-<br>4347  |
|            | X | <br> | X | X | Prior to NEPA completion, provide documentation to VDOT that the corridor was reviewed for hazmat and that no significant sites of concern were identified; EQ-121 can be used if either no hazmat issues are present or all due diligence is completed; EQ-121 is not required until R/W Acquisition | 15.10            | 42USC6901-<br>6991k |
| <b>III</b> | Х | <br> | Х | Х | Notify VDOT PC when ready for R/W Acquisition; LPA submits signed EQ-121; District Environmental Manager performs necessary reviews (for all projects) and completes EQ-201 (for CEs and EAs)   | <u>15.11</u>     |                     |
|            | X | <br> | X | X | Notify VDOT PC when ready for authorization at construction advertisement. LPA submits signed EQ-555 (for PS&E/Environmental Certification) with supporting documentation to VDOT. District Environmental Manager performs the reviews and completes the EQ-200 and EQ-103.                           | <u>15.11</u>     |                     |

<sup>\*\*</sup> For additional USC and CFR references see Appendix 15.1 - B

<sup>\*\*\*</sup> While not required, this is strongly recommended for all projects

#### Preliminary Environmental Inventory

Project Information 113200 IPM ID#: Date: 04/01/2019 District SERP Hedges, Richard Coordinator: Project Name: Church Street & Shiloh Field Review Date: 02/12/2019 Field Review Conducted Hedges, Richard L Drive Sidewalk Construction 603 City/County: Isle of Wight Zip code: 23487 Route: Road Type: Secondary 36°48' 36" Long: -76°43' 42" Lat: VDOT Prj #: 0603-046-R07, C501, Project Administered by Local Government: Yes Limits From: 150 Lf west of S. Target Advertisement Date: 08/18/2020 Johnson Ave Limits to: 550 LF east of John Funding Source: State Henry Street Additional Project Description: The proposed improvements shall tie into the existing sidewalk approximately 150 LF west of South Johnson Avenue and extend approximately 2,400 LF to the east, ending approximately 550 LF east

handicap accessible ramps and minor drainage improvements.

Project Type: Construction

Location Of Work: Work within Road Conditions: Existing Proposed existing corridor

Pavement Width (ft)

Right-of-way-width (ft)

Bridge/drainage structure?

of John Henry Street. Proposed improvements consist of concrete sidewalk, construction of

|   | Resource Information |                               |   |                    |           |  |
|---|----------------------|-------------------------------|---|--------------------|-----------|--|
| Resource  |                      | Detailed Resource Information |   |                    |           |  |
| Potential commercial, residential, or<br>non-profit displacements | #Commercial:         | 0                             | #Residential:   | 0                  | No Impact |  |
|   | #Non-Profit:         | 0                             | #Industrial:  | 0                  |           |  |
|   | Comments:            | VDOT Do                       | ocuments - This projec<br>nents.  | t will not involve |           |  |
| Known hazardous materials/waste<br>sites/landfills                | Recorded hazm        | nat sites:                    | No Impact   |                    |           |  |
|   | Observed or po       | tential sites                 |   |                    |           |  |
|   | of hazardous w       | aste notifier                 | Information online dat<br>rs, solid waste manager<br>amental incidents with | nent facilities,   |           |  |

**VIIIT** ©2019 04/01/2019

These databases were searched for potential impacts to known hazardous material sites on 02/11/2019. This search resulted in the identification of no hazardous material sites within the project area.

Comments:

DEQ 3/11/2019 - DLPR staff conducted a search (1000 foot radius) of solid and hazardous waste databases (including petroleum releases) to identify waste sites in close proximity to the project areas. DLPR staff has reviewed the submittal and offers the following comments: Hazardous Waste/RCRA Facilities- none in close proximity of the project area.CERCLA Sites- none in the zip code of the project area. Formerly Used Defense Sites (FUDS)none in close proximity of the project area. Solid Waste- none in close proximity of the project area. Virginia Remediation Program (VRP) - none in close proximity of the project area. Any soil that is suspected of contamination or wastes that are generated must be tested and disposed of in accordance with applicable Federal, State, and local laws and regulations. Some of the applicable state laws and regulations are: Virginia Waste Management Act, Code of Virginia Section 10.1-1400 et seq.; Virginia Hazardous Waste Management Regulations (VHWMR) (9VAC 20-60); Virginia Solid Waste Management Regulations (VSWMR) (9VAC 20-81); Virginia Regulations for the Transportation of Hazardous Materials (9VAC 20-110). Some of the applicable Federal laws and regulations are: the Resource Conservation and Recovery Act(RCRA), 42 U.S.C. Section 6901 et seq., and the applicable regulations contained in Title 40 of the Code of Federal Regulations; and the U.S. Department of Transportation Rules for Transportation of Hazardous Materials, 49 CPR Part 107. Please note that DEQ encourages all construction projects and facilities to implement pollution prevention principles, including the reduction, reuse, and recycling of all solid wastes generated. All generation of hazardous wastes should be minimized and handled appropriately. If you have any questions or need further information, please contact Carlos Martinez at (804) 698-4575.All construction and demolition waste, including any excess soil, must be characterized in accordance with the Virginia Hazardous Waste Management



Regulations and disposed of at an appropriate facility as applicable. For additional information, contact Jeff Deibler, DEQ-TRO at (757)518-2182. VDOT HazMat - This is a locally administered project and the locality will make the Hazardous Materials clearance prior to advertisement.

| Known underground storage tanks | Recorded tank s                                       | ites:  | 14   | Cannot be Concluded in SERP    |
|---------------------------------|---|--|--|--------------------------------|
|                                 | Observed or pot                                       | ential sites:  | 0  |                                |
|                                 | VDOT'S GIS In<br>database was ses<br>storage tanks on | tegrator under DE<br>arched for potenti<br>02/11/2019. This  | rage Tank database is contained in<br>EQ Petroleum Release Sites. This<br>al impacts to known underground<br>as search resulted in the identification<br>within the project area.  |                                |
|                                 | Comments:   | (1000 foot radiu databases (inclu waste sites in cle DLPR staff has a following comme close proximity petroleum releas of this project, p (757) 518-2115. ground water ge project must be ty VDOT HazMat project and the l | - DLPR staff conducted a search s) of solid and hazardous waste ding petroleum releases) to identify ose proximity to the project areas. reviewed the submittal and offers the tents: Petroleum Releases- none in of the project area. If evidence of a se is discovered during construction alease contact Mr. Tom Madigan at Petroleum-contaminated soils and nerated during construction of this properly characterized and disposed This is a locally administered ocality will make the Hazardous nee prior to advertisement. |                                |
| Air quality                     | Recorded Area :                                       |  | Attainment area  | Cannot be Concluded in<br>SERP |
|                                 | Volatile Organic<br>control area:                     | : Compound   | Y  |                                |
|                                 | Comments:   | project, followin<br>kept in view: 1.<br>Burning2. 9 VA<br>Emissions In ad-<br>compounds (VO<br>to be restricted.)<br>applicable: Virg<br>50-60 et seq. wh   | /2019)- During execution of the g Virginia Air regulations may be 9 VAC 5-40-5600 et seq Open C 5-50-60 et seq. Fugitive Dust dition, emissions of volatile organic OC) and oxides of nitrogen (NOX) are The following air regulations may be inia Administrative Code 9 VAC 5-iich addresses the abatement of s and fugitive dust emissions. For  |                                |



additional information, contact Laura Corl, DEQ-TRO at (757) 518-2178.

| I .                               |                |                     |  | -                              |
|-----------------------------------|----------------|---------------------|--|--------------------------------|
| Public parks and recreation areas | Parks:         | Robinson            | Recreation areas:                        | Cannot be Concluded in<br>SERP |
|                                   | LWCF Funds:    | LWCF Funds: No      |  |                                |
|                                   | DCR's Virgini  | a Outdoors Plan     | was searched for potential impacts to    |                                |
|                                   | _              | nd recreation are   |  |                                |
|                                   | -              | the project area.   | •  |                                |
|                                   | Comments:      | VDOT Docu           | nents - VOP identified Robinson Park     |                                |
|                                   |                | within a one r      | nile radius from the project area. The   |                                |
|                                   |                | locality will b     | e responsible for coordination with the  |                                |
|                                   |                | resource agen       | cies to make a determination.            |                                |
| Public waterfowl/wildlife refuges | Refuges:       |                     | Virginia Land<br>Holdings:               | No Impact                      |
|                                   | VDGIF's onlin  | ie Fish and Wild    | life Information Service database and    |                                |
|                                   | DCR's Virgini  | a Outdoors Plan     | was searched for potential impacts to    |                                |
|                                   | public waterfo | wl/wildlife refug   | ges and Virginia Land holdings. These    |                                |
|                                   | resources are  | not present with    | in or adjacent to the project.           |                                |
|                                   | Comments:      | DGIF databas        | se search does not identify any wildlife |                                |
|                                   |                | refuges or Vi       | rginia Land Holdings within 2.0 miles    |                                |
|                                   |                | of the project      | area.                                    |                                |
| Agricultural/forestal districts   | Number of agr  | ricultural district | s: 0                                     | No Impact                      |
|                                   | Number of for  | estal districts:    | 0  |                                |
|                                   | Anticipated #  | of acres impacte    | d in Agricultural/forestal operation: 0  |                                |
|                                   | Anticipated #  | of acres impacte    | d in Agricultural/forestal district: 0   |                                |
|                                   | Comments:      | VDOT Docu           | nents - GIS Integrator does not identify |                                |
|                                   |                | any AFD loca        | ations within the project's area of      |                                |
|                                   |                | potential effe      | ct.                                      |                                |
| Farm land                         | Name or Loca   | tion of farm:       |  | No Impact                      |
|                                   | Acres impacte  | d:                  |  |                                |
|                                   | Comments:      | VDOT Docu           | nents - This project will not impact     |                                |
|                                   |                | farm land.          |  |                                |
| Forest land                       | Name or Loca   | tion of forest:     |  | Cannot be Concluded in<br>SERP |
|                                   | Acres impacte  | d:                  |  |                                |
|                                   | Comments:      |                     | OT Documents - GIS Integrator            |                                |
|                                   | Committee.     |                     | est land within a one mile radius from   |                                |
|                                   |                | the project are     | ea. The Department Of Forestry has not   |                                |
|                                   |                | provided com        | ments. The locality will be responsible  |                                |
|                                   |                | for coordinati      | on with DOF to make a determination.     |                                |



|                              | L              |  |                        |
|------------------------------|----------------|--|------------------------|
| Existing open space easement | Number and l   | ocations of easements:   | No Impact              |
|                              | Comments:      | VOF ()- GIS Integrator did not identify existing open                      |                        |
|                              |                | space easements within one mile from the project                           |                        |
|                              |                | area.  |                        |
| Geology of site              | Location of ar | eas of concern:  | Cannot be Concluded in |
|                              |                |  | SERP                   |
|                              | Comments:      | DMME ()- GIS Integrator search identified the                              |                        |
|                              |                | following features within a one mile radius from the                       |                        |
|                              |                | project limits: Chesapeake Group and Windsor                               |                        |
|                              |                | Formation. The locality will be responsible for                            |                        |
|                              |                | coordination with DMME to make a determination.                            |                        |
| Public water supply          | Location of pu | ablic water supply: Off of East Griffin                                    | Cannot be Concluded in |
|                              |                | St.  | SERP                   |
|                              | VDH's public   | water supply information is contained in VDOT's GIS                        |                        |
|                              | 1 -            | er Surface Water Intake, Surface Water Intake                              |                        |
|                              | Watersheds, V  | Vells and Springs, and Wells and Springs Protection                        |                        |
|                              | Zones. This da | atabase was searched for potential impacts to known                        |                        |
|                              | public water s | upplies on 02/11/2019. This search resulted in the                         |                        |
|                              | identification | of potential for public water supplies within the project                  |                        |
|                              | area.          |  |                        |
|                              | Comments:      | VDH-ODW 2/22/2019 - VDH - Office of Drinking                               |                        |
|                              |                | Water has reviewed the above project. Below are our                        |                        |
|                              |                | comments as they relate to proximity to public                             |                        |
|                              |                | drinking water sources (groundwater wells, springs                         |                        |
|                              |                | and surface water intakes). Potential impacts to                           |                        |
|                              |                | public water distribution systems or sanitary sewage                       |                        |
|                              |                | collection systems must be verified by the local                           |                        |
|                              |                | utility. The following public groundwater wells are                        |                        |
|                              |                | located within a 1-mile radius of the project site:PWS                     |                        |
|                              |                | ID Number City/County System Name Facility Name                            |                        |
|                              |                | 3093900ISLE OF WIGHTWINDSOR_TOWN   |                        |
|                              |                | OFWELL #5There are no surface water intakes                                |                        |
|                              |                | located within a 5-mile radius of the project site. The                    |                        |
|                              |                | project is within the watershed of the following                           |                        |
|                              |                | public surface water sources:PWS ID Number                                 |                        |
|                              |                | System Name Facility Name 3710100NORFOLK,                                  |                        |
|                              |                | CITY OFWESTERN BRANCH3710100NORFOLK,<br>CITY OFLAKE PRINCE Best Management |                        |
|                              |                | Practices should be employed, including Erosion &                          |                        |
|                              |                | Sedimentation Controls and Spill Prevention                                |                        |
|                              |                | Controls & Countermeasures on the project site.                            |                        |
|                              |                | VDOT Documents - GIS Integrator identified wells                           |                        |
|                              |                | and springs protection zones within one mile from                          |                        |
|                              |                |  |                        |



the project area. The locality will be responsible for coordination with VDH to make a determination.

| 1                                |                                  |  | 4                              |
|----------------------------------|----------------------------------|--|--------------------------------|
| Scenic resources                 | Wild and scenic rivers:          | 0  | No Impact                      |
|                                  | Virginia Byways:                 | 0  |                                |
|                                  | DCR's Virginia Outdoors Plan     | was searched for potential impacts to    |                                |
|                                  | Wild and Scenic Rivers. Virgin   | nia Byways Map was searched for          |                                |
|                                  | potential impacts to State Scen  | ic Byways. These resources are not       |                                |
|                                  | present within or adjacent to th | ne project area.                         |                                |
|                                  | Comments: VOP does no            | t identify any wild and scenic rivers or |                                |
|                                  | Virginia State                   | Byways within the project area.          |                                |
| Threatened or endangered species | DGIF identified a FE, FT, SE     | or ST terrestrial or aquatic species in  |                                |
|                                  | their Collections database with  | in a 2 mile radius of the project,       |                                |
|                                  | therefore the project is under r | eview by VDOT's Biologist : N            | ]                              |
|                                  | DCR identified a FE, FT, SE o    | r ST plant or insect species in the      |                                |
|                                  | VDACS/DCR database, theref       | ore the project is under review by       |                                |
|                                  | VDOT's Biologist : N             |  |                                |
|                                  | VDOT's Biologist has reviewe     | d the available information and          | Cannot be Concluded in         |
|                                  | determined the Level of Impac    | t at this stage : N                      | SERP                           |
|                                  | Comments: DCR/VDACS( 03.         | /11/2019 )The current activity will not  | ]                              |
|                                  |                                  | sted plants or insects. The VDGIF        |                                |
|                                  |                                  | e locations, including threatened and    |                                |
|                                  | endangered species, trout strea  | ms, and anadromous fish waters that      |                                |
|                                  | may contain information not d    | ocumented in this letter. Their database |                                |
|                                  | may be accessed from http://va   | fwis.org/fwis, or contact Ernie          |                                |
|                                  | Aschenbach at 804-367-2733       | or Ernie.Aschenbach@dgif.virginia.gov.   |                                |
|                                  | VDOT (02/11/2019 )-A two-m       | ile radius search was conducted to       |                                |
|                                  | identify any threatened or enda  | angered species.                         |                                |
|                                  | No T&E species are document      | ed within the 2 mile search radius       |                                |
|                                  | VDOT Documents - The local       | ity will be responsible for coordination |                                |
|                                  | with the resource agencies to n  |  |                                |
|                                  | DGIF (03/15/2019 )-We suppo      | ort the VDOT work plan as proposed,      |                                |
|                                  |                                  | following recommendations we do not      |                                |
|                                  | anticipate the project to result | in adverse impact to resources under our |                                |
|                                  | purview. We recommend stric      | t adherence to E&S controls during all   |                                |
|                                  | land disturbing activities.      |  |                                |
| Natural heritage resources       | Documented? :                    | Y  | Cannot be Concluded in<br>SERP |
|                                  | Site visit performed by DCR?     | : N                                      |                                |
|                                  | Date Site visit performed? :     |  |                                |
|                                  |                                  |  |                                |
|                                  | Comments: DCR (03/11/            | 2019)- The Department of Conservation    |                                |
|                                  |                                  |  |                                |



and Recreation (DCR) has searched its Biotics Data System for occurrences of natural heritage resources from the area outlined on the submitted map. Natural heritage resources are defined as the habitat of rare, threatened, or endangered plant and animal species, unique or exemplary natural communities, and significant geologic formations. Biotics historically documents the presence of natural heritage resources within two miles of the project area. However, due to the scope of the activity and the distance to the resources, we do not anticipate that this project will adversely impact these natural heritage resources. There are no State Natural Area Preserves under DCR's jurisdiction in the project vicinity. Many invasive plant species are adapted to take advantage of soil disturbances and poor soil conditions. These adaptations are part of what enable certain species to be invasive. Non-native invasive plants are found through Virginia. Therefore, the potential exists for some VDOT projects to further the establishment of invasive species. To minimize the potential for invasive species infestation, projects should be conducted to minimize the area of disturbance, and disturbed sites should be revegetated with desirable species at the earliest opportunity following disturbance. Equally as important, species used for revegetation should not include the highly invasive species that have traditionally been used for revegetating disturbed sites. We recommend VDOT avoid using crown vetch, tall fescue, and autumn olive if at all possible.All VDOT projects on stateowned lands must comply with the Virginia Erosion & Sediment Control (ESC) Law and Regulations, the Virginia Stormwater Management (SWM) Law and Regulations, the most current version of the DCR approved VDOT Annual ESC and SWM Specifications and Standards, and the project-specific ESC and SWM plans. [Reference: VESCL §10.1-560, §10.1-564; VESCR§4VAC50-30 et al; VSWML §10.1-603 et al; VSWMR §4VAC-3-20 et al].

| Trout waters | Location :        |   | No Impact |
|--------------|-------------------|---|-----------|
|              | A search of VDG   | FIF's online Fish and Wildlife Information Service    |           |
|              | database revealed | l no trout waters within 2 miles of the project area. |           |
|              | Comments:         | DGIF database search does not identify any trout      |           |
|              |                   |   |           |

VIIIT 62019 04/01/2019

water locations within two miles of the project area.

|                                     |   | water locations within two miles   | or the project area.   |                                |
|-------------------------------------|---|--|--|--------------------------------|
| Anadromous fish                     | Location :  |  |  | No Impact                      |
|                                     | 1   | GIF's online Fish and Wildlife Info<br>ed no anadromous fish waters withi  |  |                                |
|                                     | Comments:   | DGIF database search does not id<br>anadromous fish locations within<br>project area.  |  |                                |
| Known shellfish grounds             | Location :  |  |  | No Impact                      |
|                                     | Comments:   | VMRC was not contacted for the<br>project does not involve a waterb<br>area exceeding five square miles.                       |  |                                |
| 100-year floodplain areas           | FEMA FIRM C   | community Panel Number :   | 51093C0265E  | Cannot be Concluded in<br>SERP |
|                                     | Within 100-yea  | r floodplain ?   | Y  |                                |
|                                     | Comments:   | VDOT Documents - The project to<br>Zone A.   | ermini is located in   |                                |
| Existing public access to waterways | Access Exist? :   |  | N  | No Impact                      |
|                                     | Recreation Use  | Bridge   |  |                                |
|                                     | There is no brid  | lge.   |  |                                |
|                                     | Comments:   | VDOT Documents - Access to pu<br>unavailable in the project area.  | blic waterways is  |                                |
| Federal Property                    | Name or Locat   | •  |  | No Impact                      |
|                                     | Comments:   | VDOT Documents - This project federal property.  | does not involve   |                                |
| Historic resource                   | Previously reco   | rded architectural resources ? :   | No   |                                |
|                                     | Previously reco   | rded archaeological resources ? :  | No   |                                |
|                                     | which a project<br>properties, if an<br>ground-disturbi | al Effects: The APE is the geographics to the character are present. For archaeology, the ng activities, including all easemen | ter or use of historic<br>APE is the limits of<br>ts - construction, | 1                              |
|                                     | drainage, utility<br>to the proposed                    | <ul> <li>etc. For architecture, the APE is the sidewalk.</li> </ul>  | ne parcels adjacent  |                                |
|                                     | Effect determin   |  |  |                                |
|                                     | Studies Needed  | to ID Historic Properties :  |  |                                |
|                                     | Comments: It  | will be the responsibility of the loc  | ality to consult   |                                |
|                                     | directly with the                                       | e VDHR to resolve issues concerni  | ng project effects on  |                                |
|                                     | 1   | es if a Corps water quality permit is  | needed for this  |                                |
|                                     | state funded pro  | oject.   |  | l                              |



| Water quality permits | Streams involv  | red? N  | Cannot be Concluded in<br>SERP |
|-----------------------|-----------------|---|--------------------------------|
|                       | If yes, name of | f stream(s):  |                                |
|                       | If yes, streamf | low is:   |                                |
|                       | Wetlands invo   | lved?: N  | 1                              |
|                       | If yes, amount  | of impact   |                                |
|                       |                 |   | 1                              |
|                       | Are permits re  | quired: N   |                                |
|                       | If yes, type of | permit required :   | Cannot be Concluded in<br>SERP |
|                       |                 | VMRC ( )- VMRC was not contacted for the purpose  |                                |
|                       | Comments :      | of this project does not contain a waterbody with a   |                                |
|                       |                 | drainage area exceeding five square miles.  | 1                              |
|                       |                 | (03/11/2019)-Based on the scope of work an onsite   |                                |
|                       |                 | survey should be conducted to determine the   |                                |
|                       |                 | location, extent, and type of surface waters present.   |                                |
|                       |                 | Avoid and minimize impacts to surface waters to the   |                                |
|                       |                 | greatest extent practicable. Based on the information   |                                |
|                       |                 | provided, a VWP Permit may be required for  |                                |
|                       |                 | unavoidable impacts to surface waters. Compensation<br>for unavoidable impacts may be required. If the  | 1                              |
|                       |                 | project involves a bridge or culvert installation or  |                                |
|                       |                 | replacement, determine if natural stream channel  |                                |
|                       |                 | design measures can be employed. During demolition  |                                |
|                       |                 | of the existing bridge, all equipment and waste   |                                |
|                       |                 | materials must be retained and prevented from   |                                |
|                       |                 | entering surface waters. Address the feasibility of   |                                |
|                       |                 | installing instream structures such as a crossvane  |                                |
|                       |                 | and/or constructing bankfull benches and/or   |                                |
|                       |                 | recreating pre-existing streambanks. Applicant  |                                |
|                       | DEQ-Water :     | should attempt to eliminate or reduce the amount of   |                                |
|                       | DDQ-Water.      | riprap to the greatest extent possible.Potential adverse  | <u>:</u>                       |
|                       |                 | impacts to water quality and wetlands resulting from  |                                |
|                       |                 | surface runoff due to construction activities must be   |                                |
|                       |                 | minimized. This can be achieved by using Best   |                                |
|                       |                 | Management Practices (BMPs). Permanent or   |                                |
|                       |                 | temporary impacts to surface waters and wetlands  |                                |
|                       |                 | may require a permit pursuant to §401 of the Clean  |                                |
|                       |                 | Water Act, Virginia Code §62.1-44.15:20, and  |                                |
|                       |                 | Virginia Administrative Code 9 VAC 25-210-10 et<br>seq. Provided that any and all necessary permits are |                                |
|                       |                 | obtained and complied with, the project will be   |                                |
|                       |                 | consistent with DEQ program requirements. The   |                                |
|                       |                 | consistent with DEQ program requirements. The   |                                |

**VIIIT** ©2019

04/01/2019

project may require a VPDES construction general

permit. Please contact DEQ Central Office for additional information. There does not appear to be any other permit requirements under the VPDES permit regulations applicable to the activity described in this document.

VDOT Comments : Based on a review of VDOT's Geographic
Information System, streams or wetlands are mapped
in the vicinity of the project. The Locality/PPTA
Contractor administering this project is responsible
for verifying the permit needs of the project. The
Locality/PPTA Contractor is also responsible for
acquiring and complying with all applicable water
quality permit requirements. Information on how to
comply with these requirements can be found at
http://www.virginiadot.org/business/locally\_administ
ered\_projects\_manual.asp.

#### Overall Project Comments:

The findings in this PEI are a preliminary step in gathering environmental information about the human and natural resources in the project study area. Continuing coordination with agencies will be necessary to verify further need for studies, surveys, permit types, and clearances. The PEI is not a substitute for the studies and agency coordination necessary to identify specific project impacts. Project design will include all practicable measures to minimize harm to threatened or endangered species. Project design will include all practicable measures to avoid encroachment on wetlands, and if not possible, minimize those encroachments to the maximum extent practicable. Strict erosion and sediment control measures are employed and monitored by VDOT on all road construction projects. This project will be constructed in accordance with the Erosion and Sediment Control Laws and with the Stormwater Management Regulations to ensure the protection of public waters.

